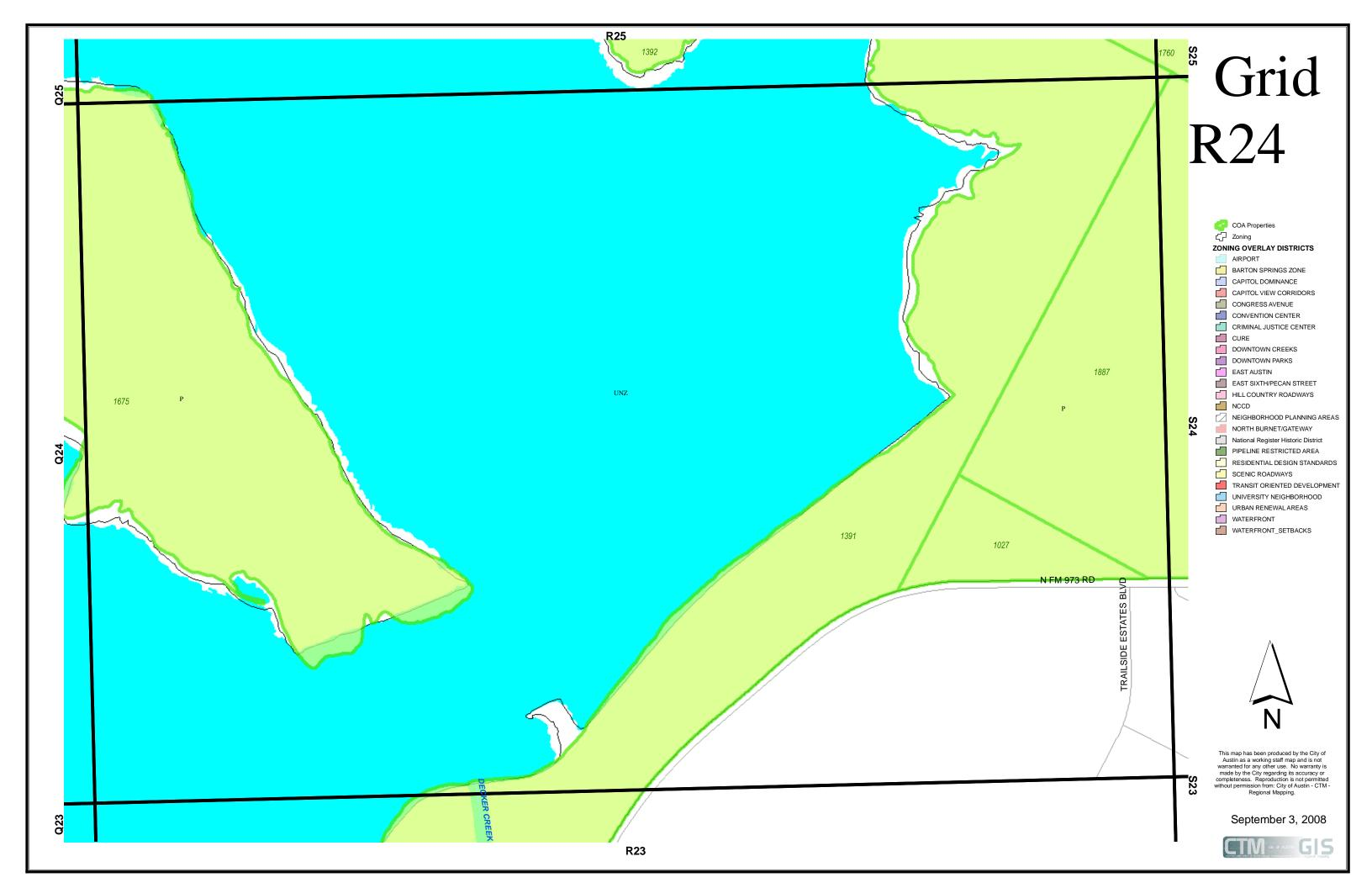
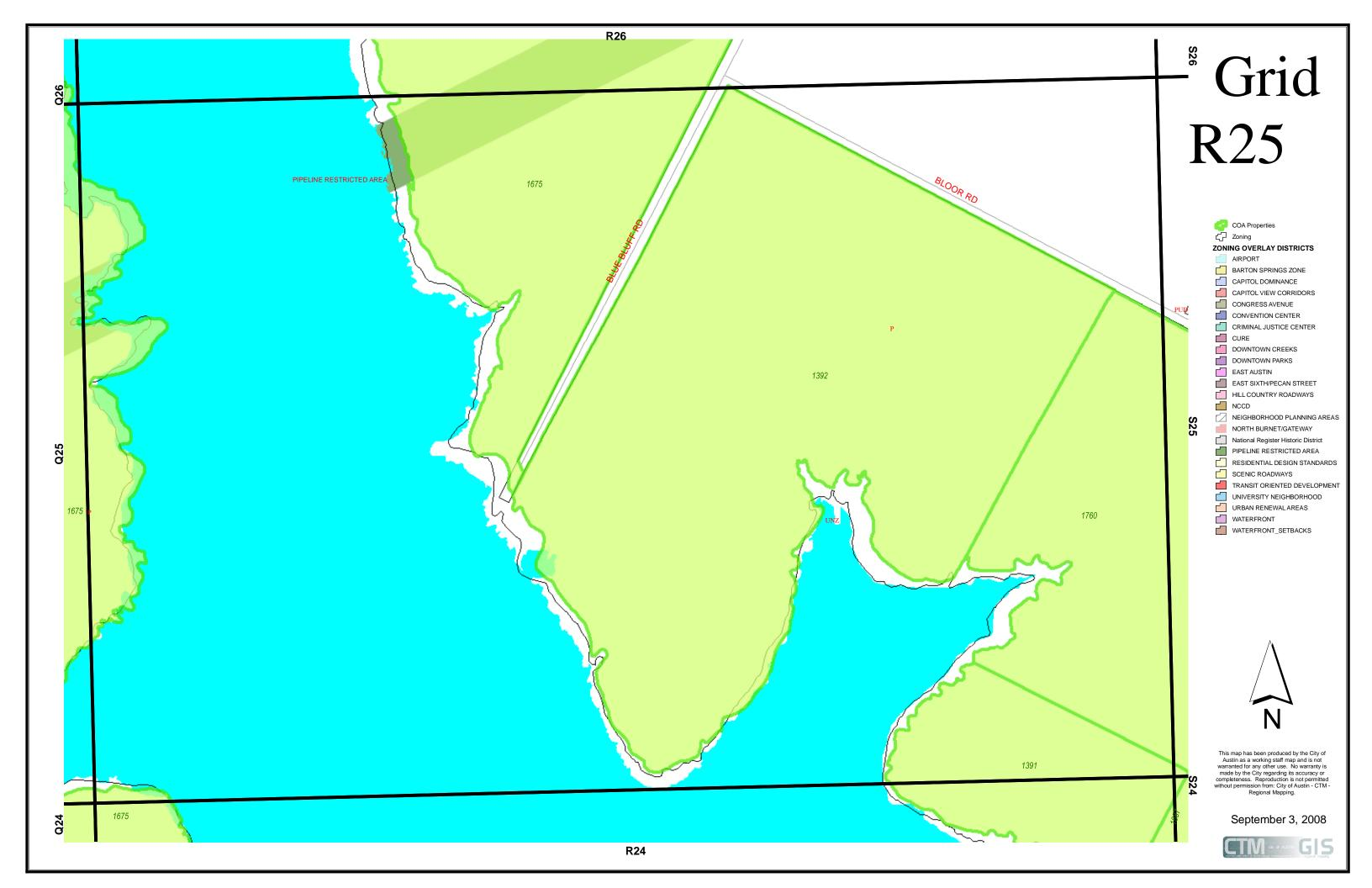


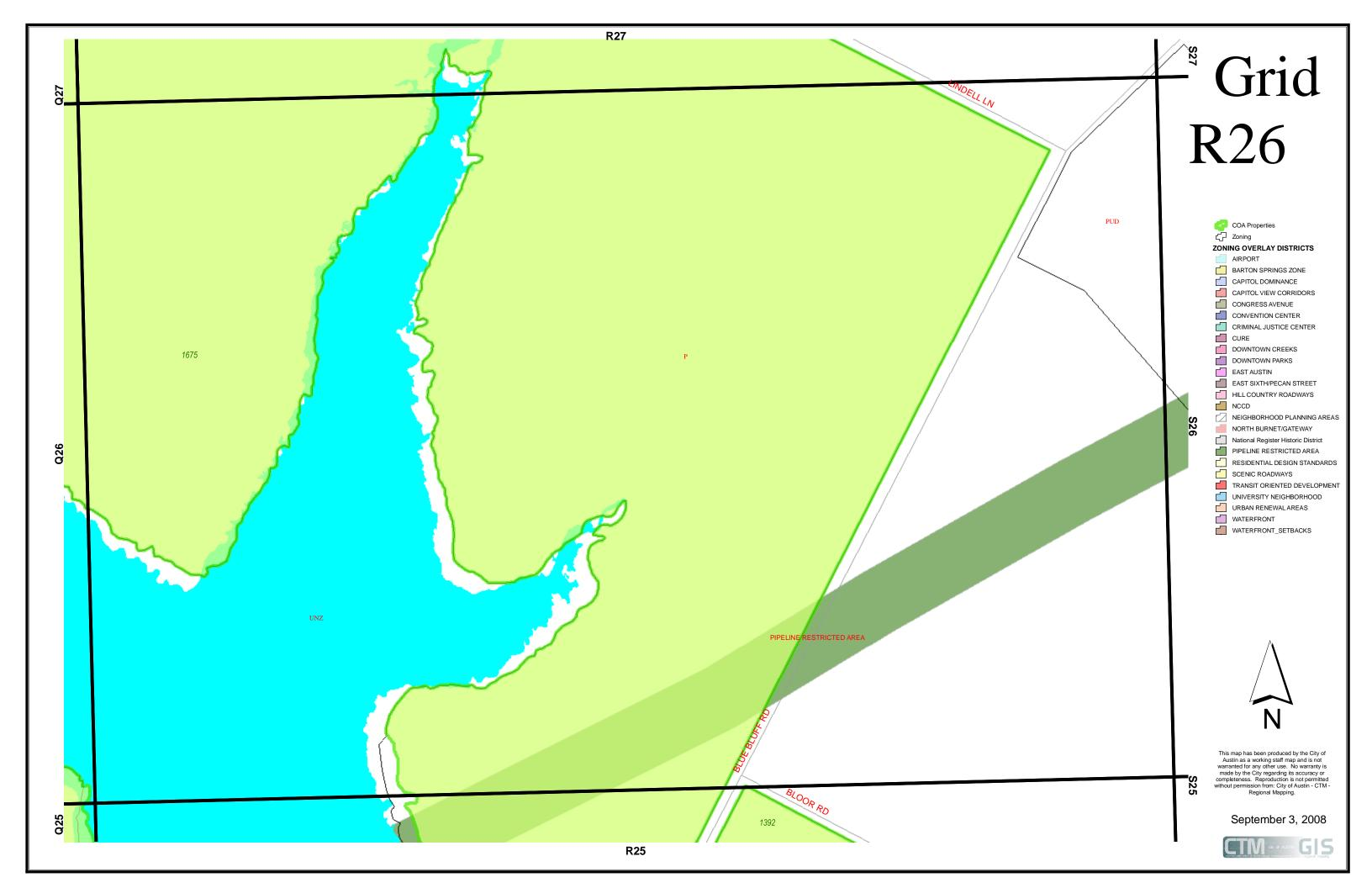


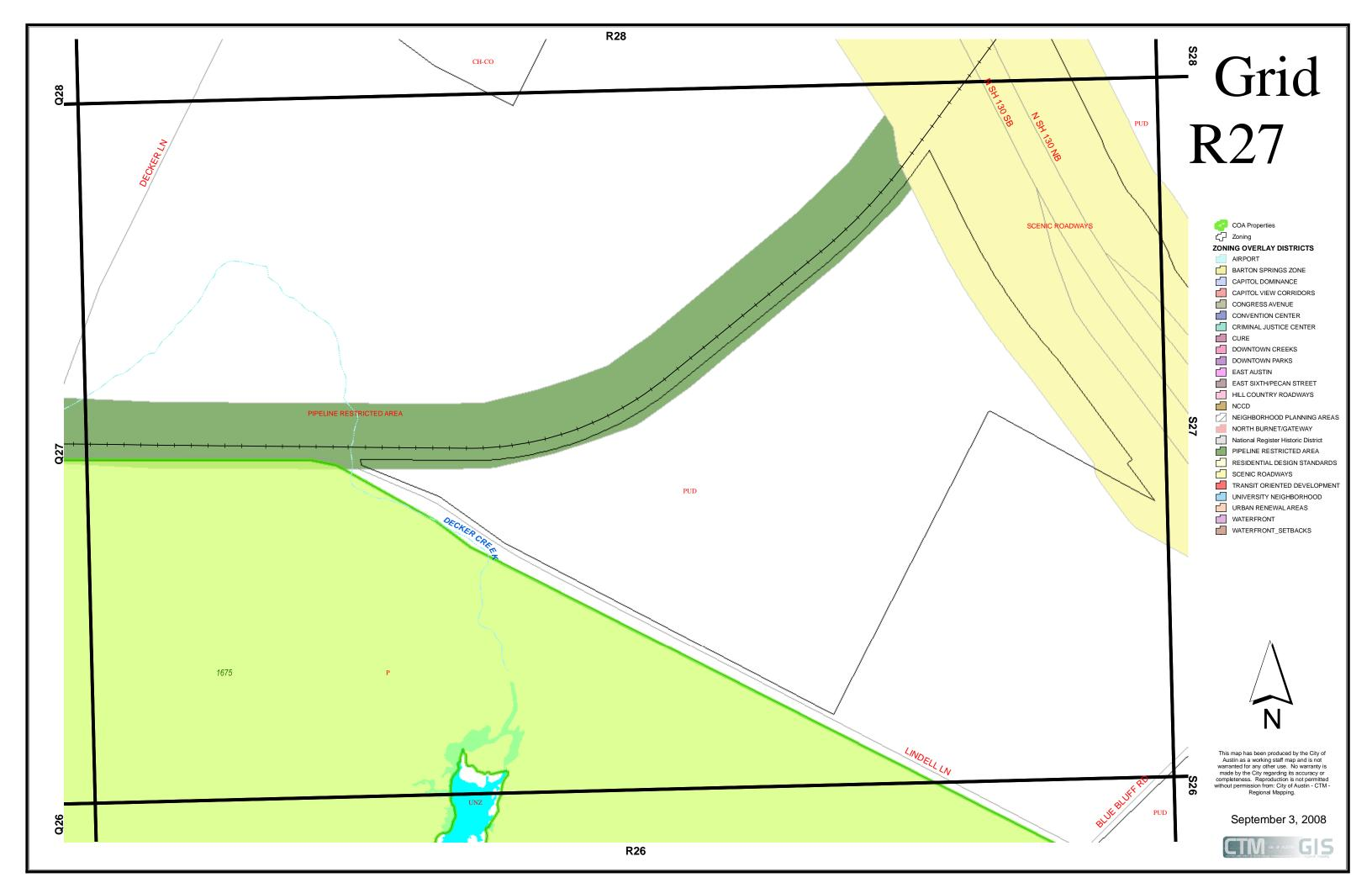
RUMFELDT ST HIGHSMITH ST & O HIGHSMITH ST & O HIGHSMITH ST HIGHSMITH HIGHSMITH ST HIGHSMITH HIGHSMITH HIGHSM	- ^s Grid R19
10 ² 10 ²	COA Properties Coning CONING OVERLAY DISTRICTS AIRPORT BARTON SPRINGS ZONE CAPITOL DOMINANCE CAPITOL VIEW CORRIBORS CONGRESS AVENUE CONVENTION CENTER CONVENTION CENTER CURE DOWNTOWN CREEKS DOWNTOWN PARKS EAST AUSTIN EAST SIXTH/PECAN STREET HILL COUNTRY ROADWAYS NCCD NEIGHBORHOOD PLANNING AREAS NORTH BURNET/GATEWAY National Register Historic District PIPELINE RESTRICTED AREA RESIDENTIAL DESIGN STANDARDS SCENIC ROADWAYS SCENIC ROADWAYS TRANSIT ORIENTED DEVELOPMENT UNIVERSITY NEIGHBORHOOD URBAN RENEWAL AREAS WATERFRONT WATERFRONT WATERFRONT_SETBACKS
	<image/> <image/> <page-header><text><text><text><text></text></text></text></text></page-header>

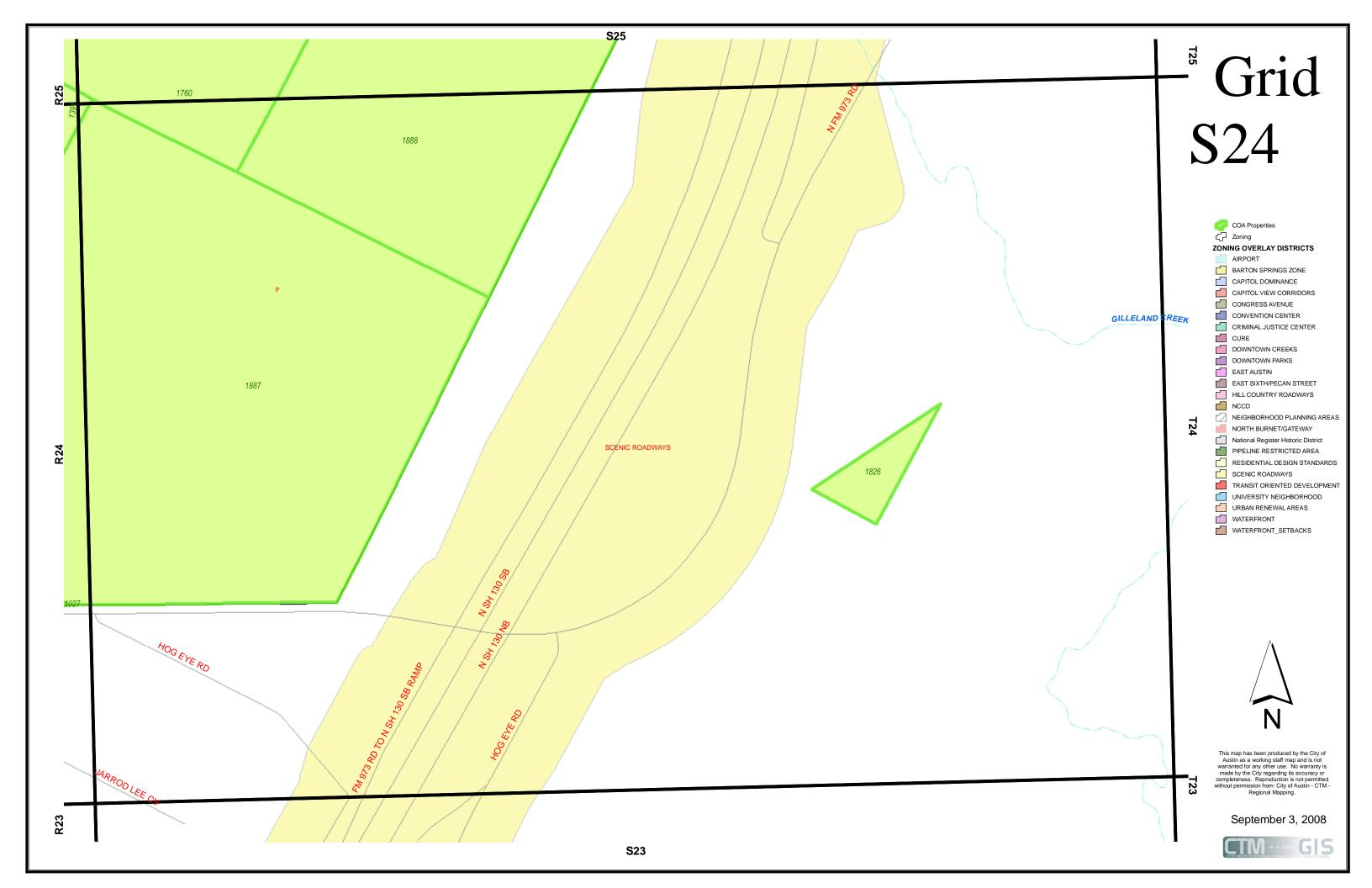


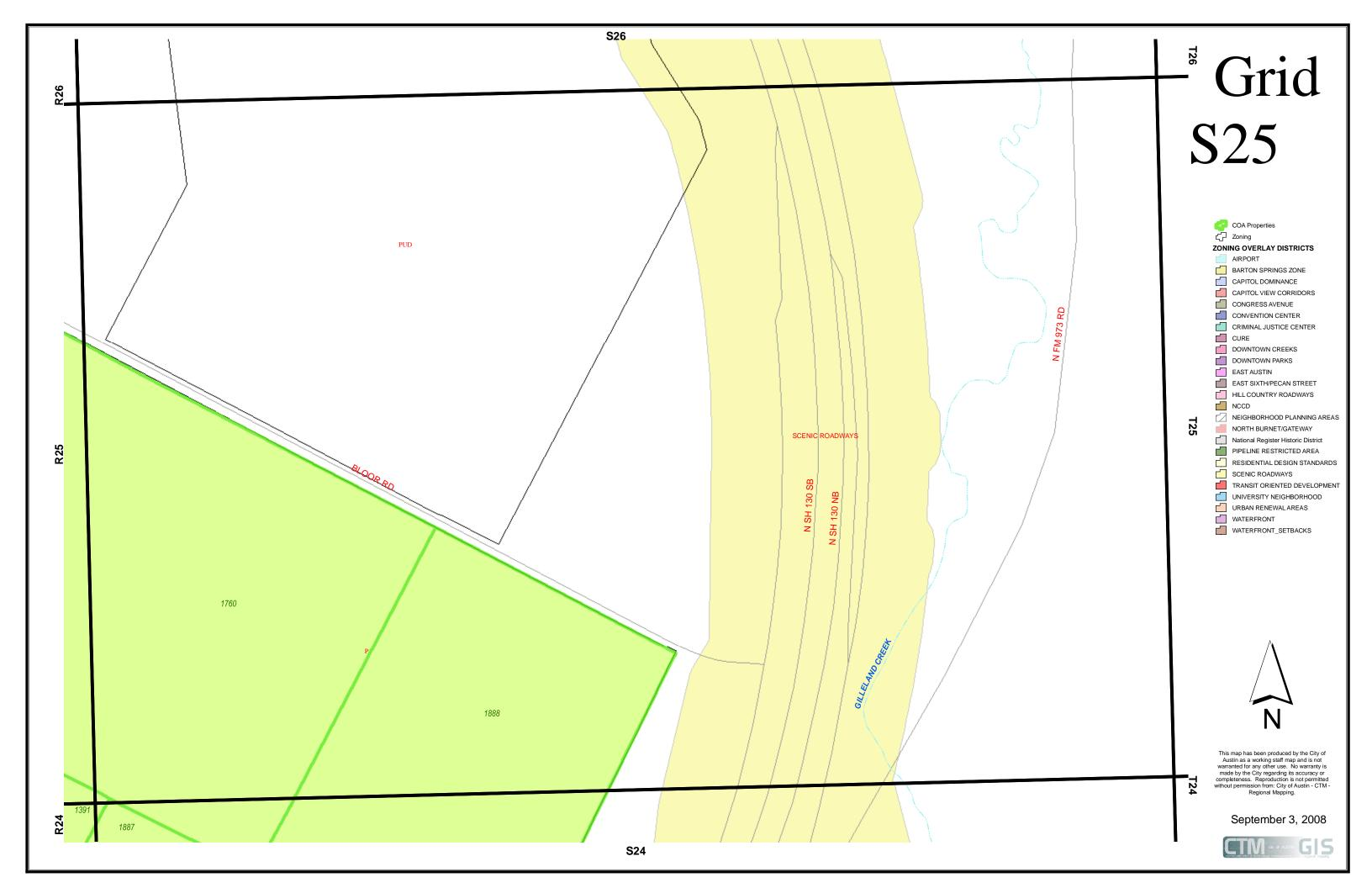


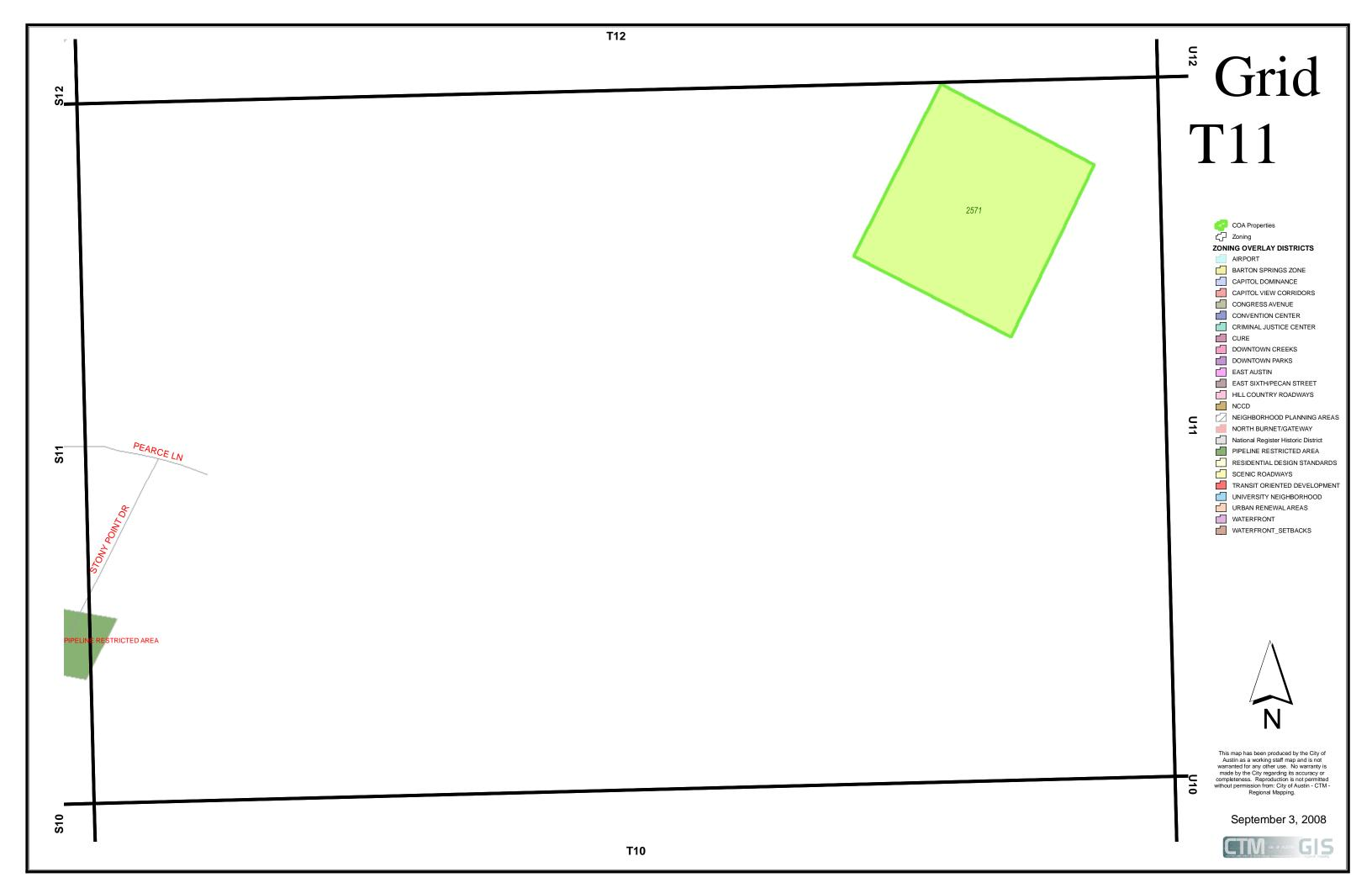




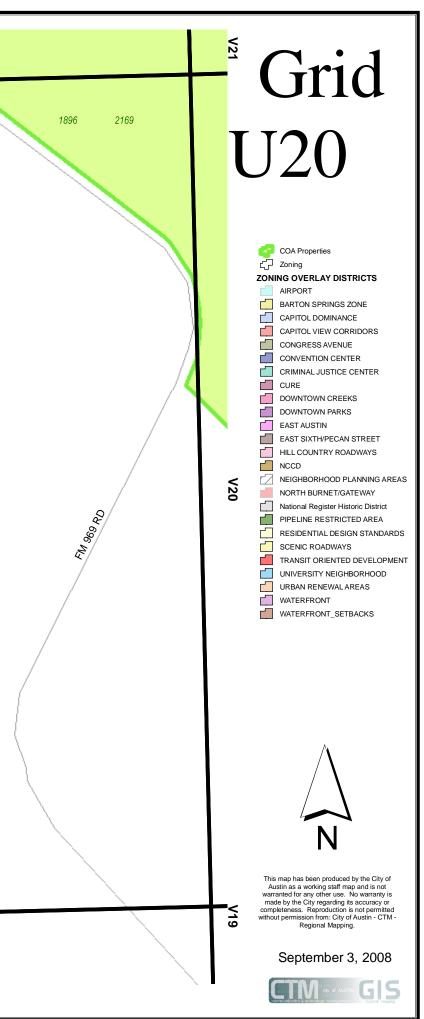


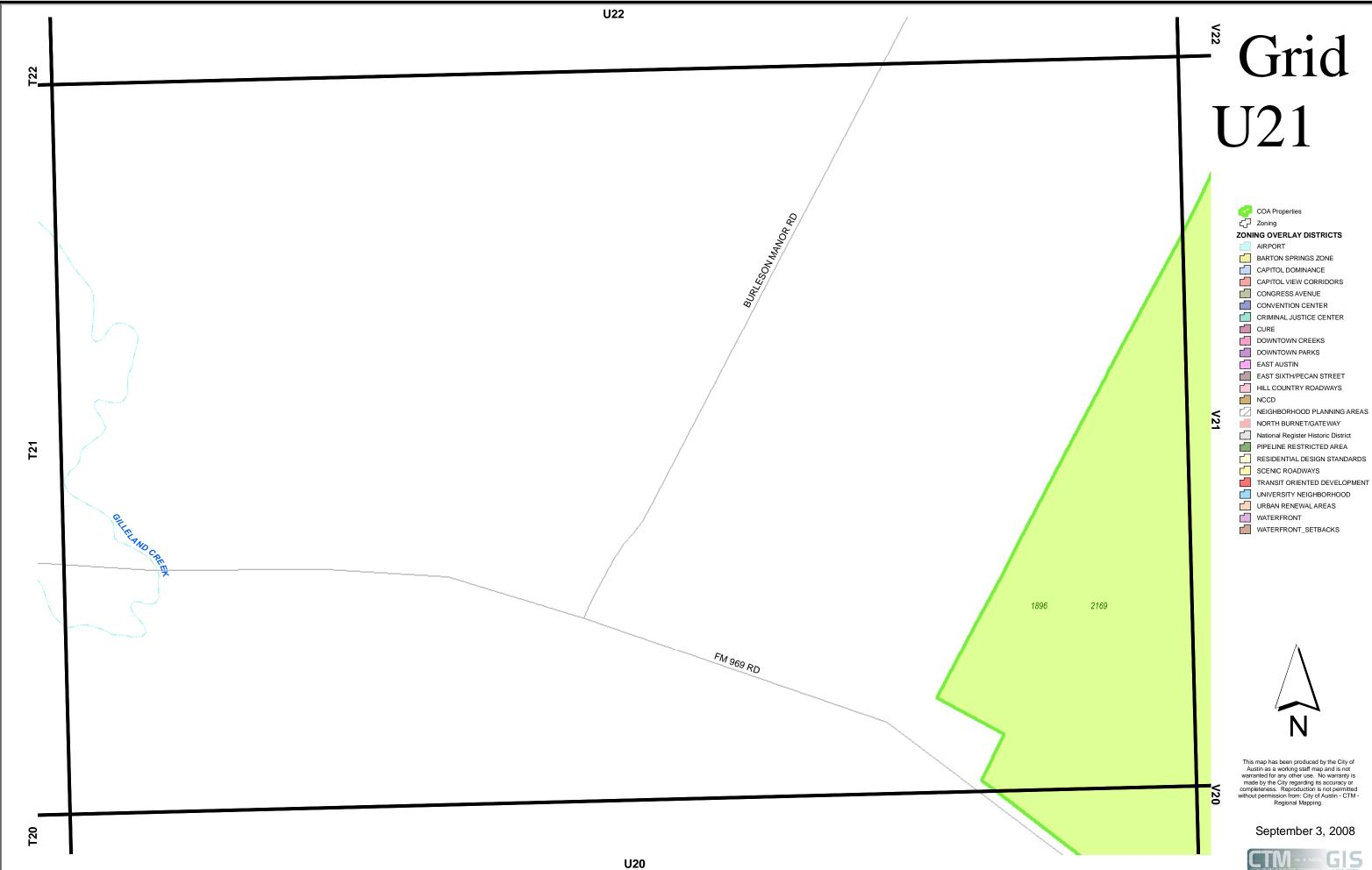


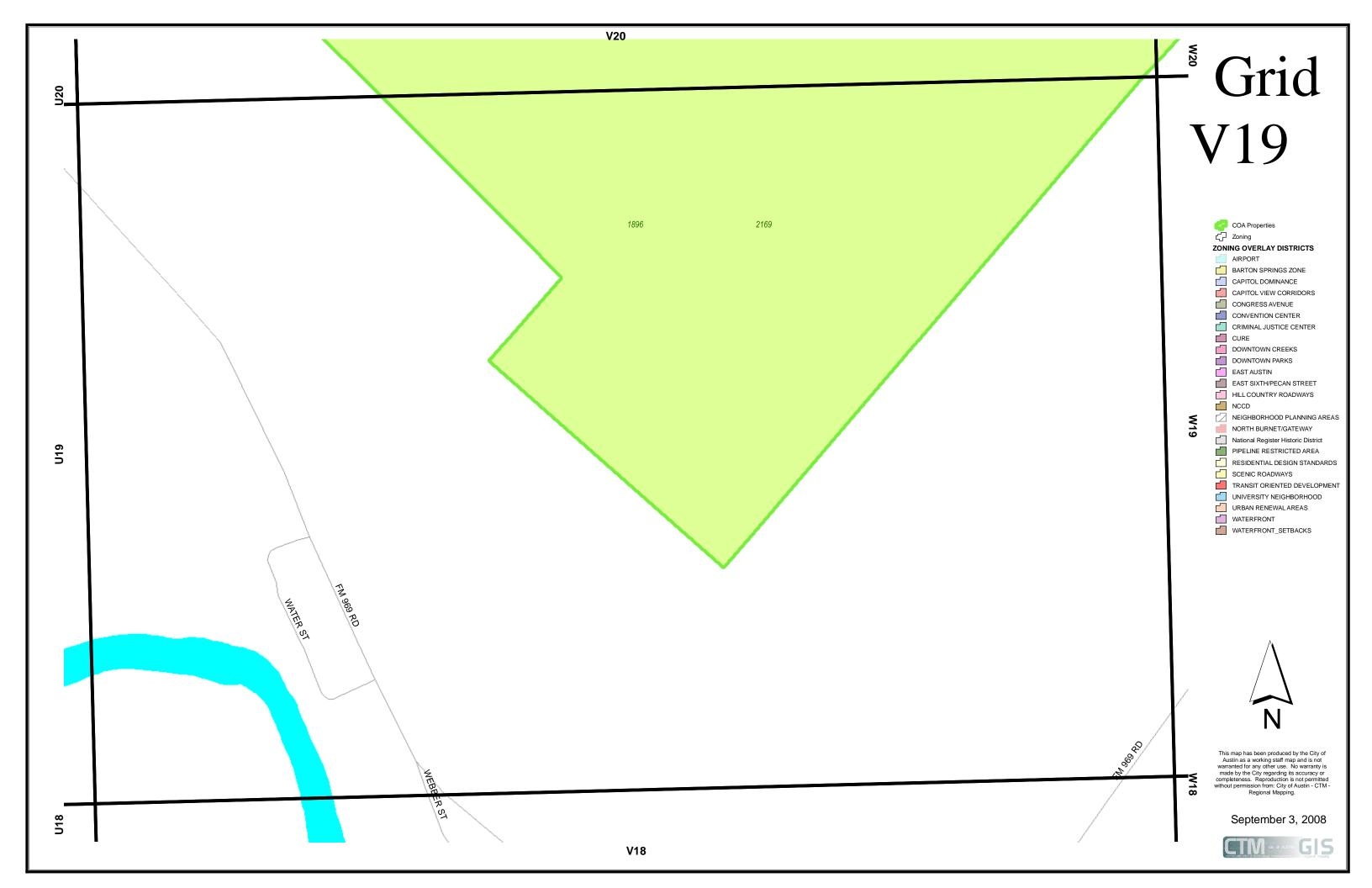


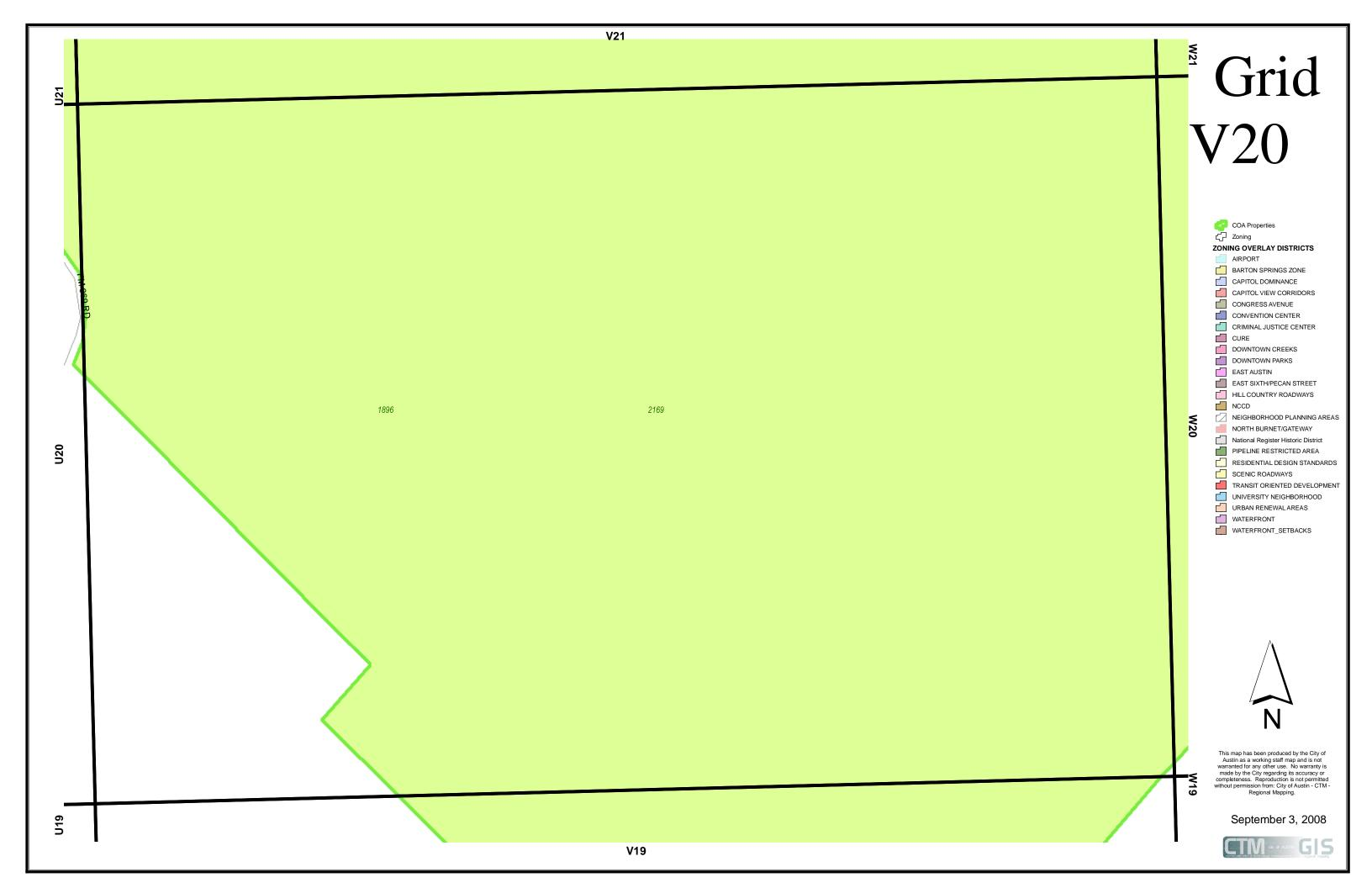


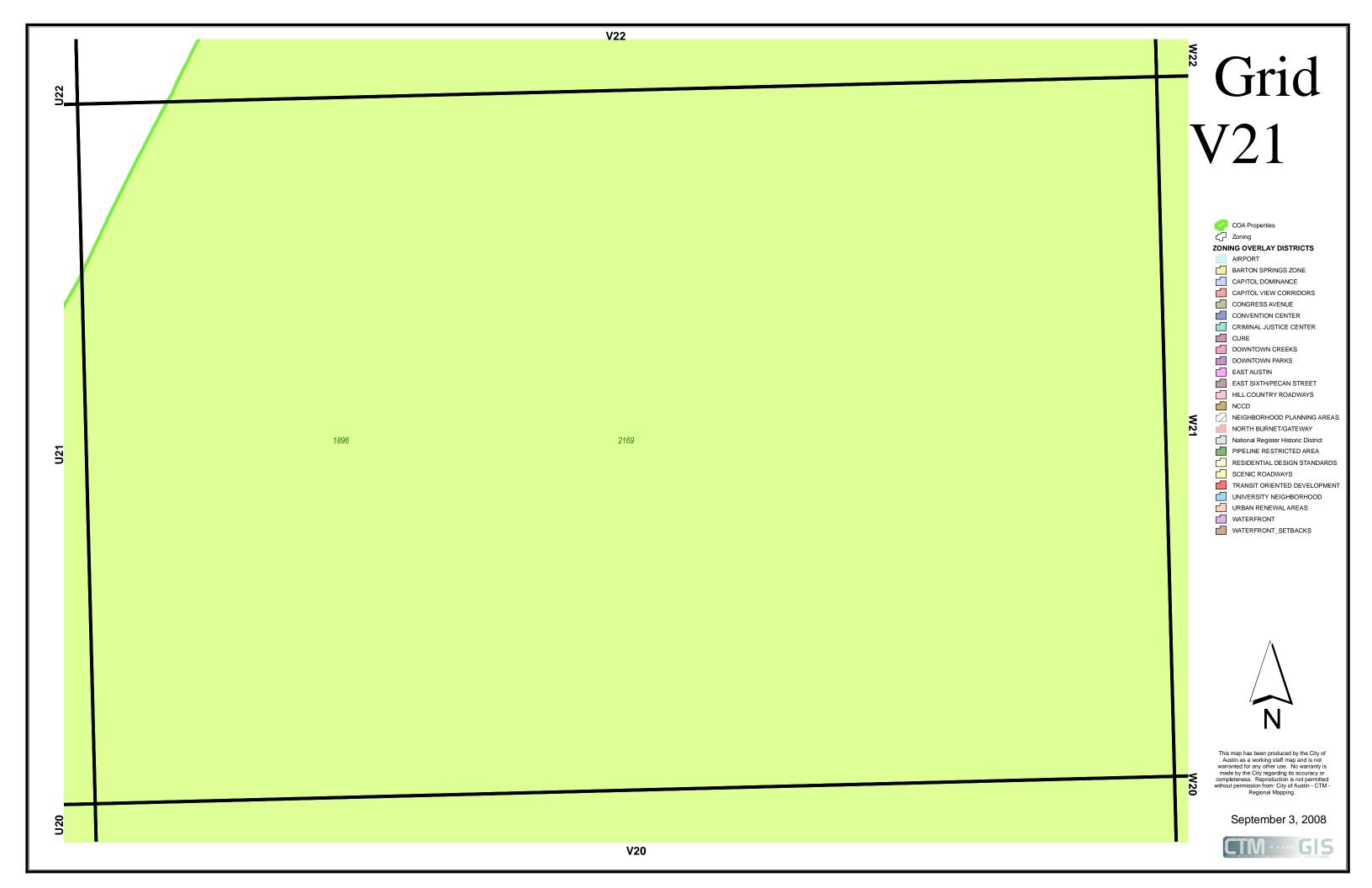
5	U21	
0		
T20		
T19	U19	

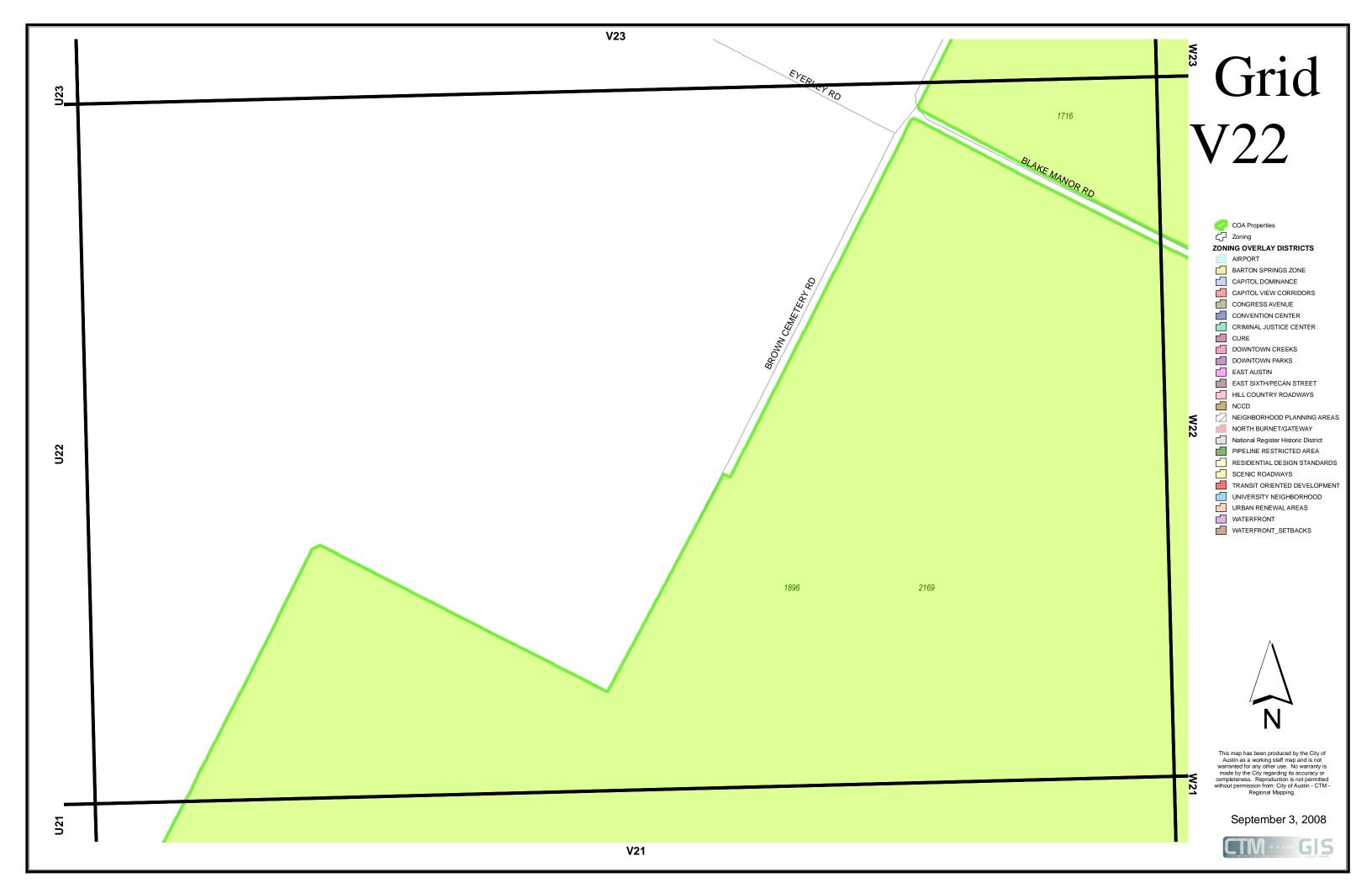




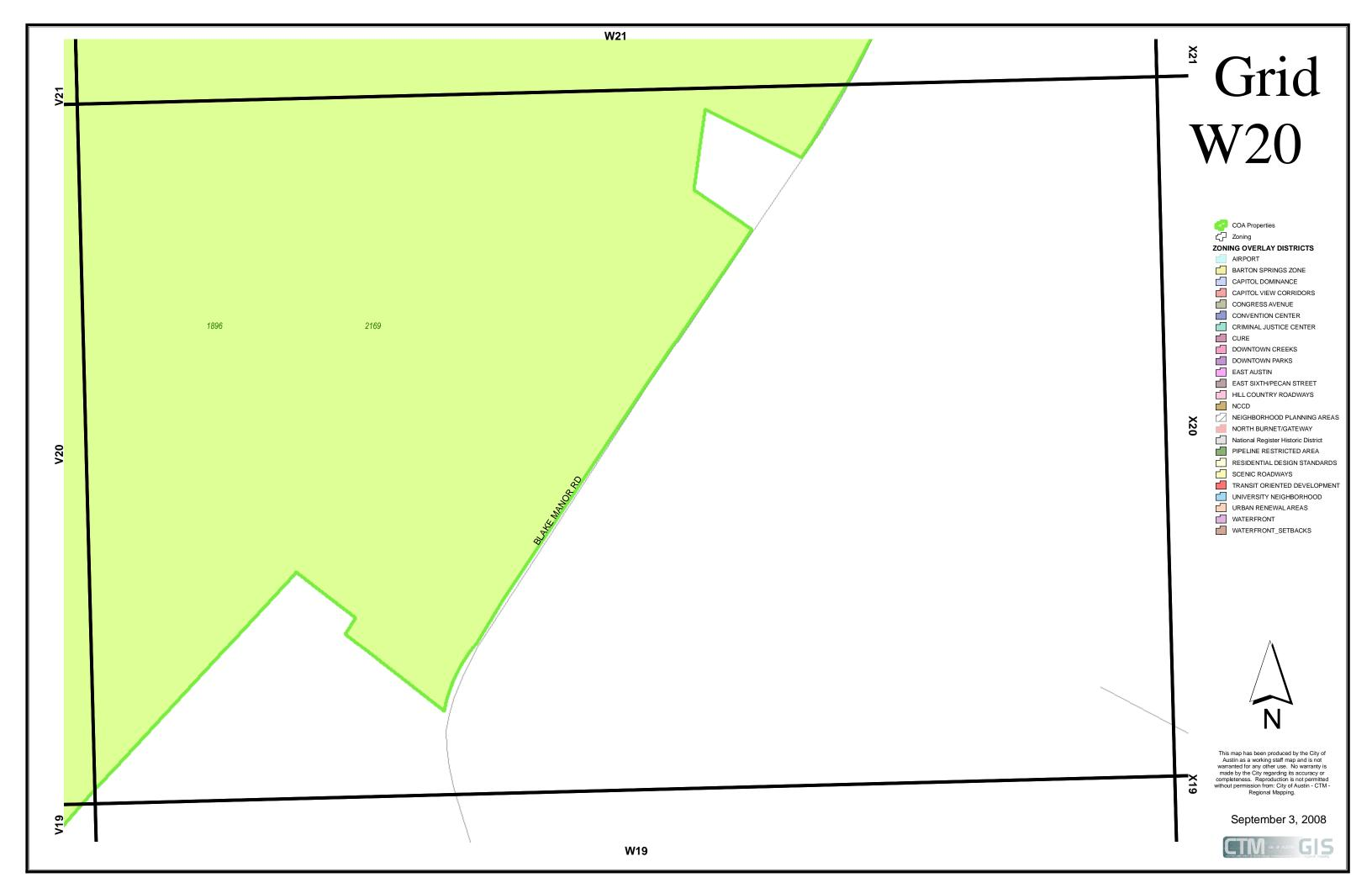


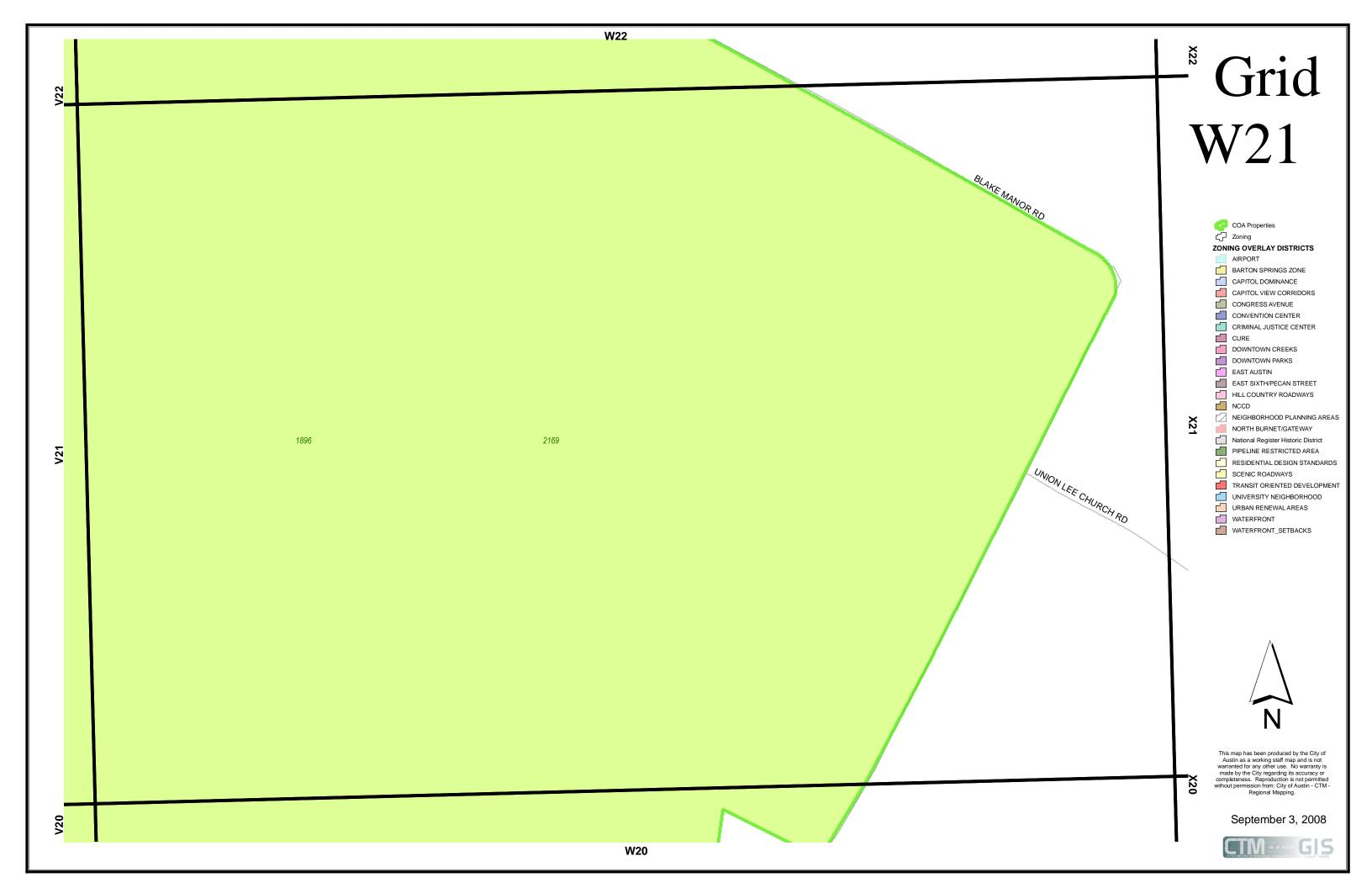


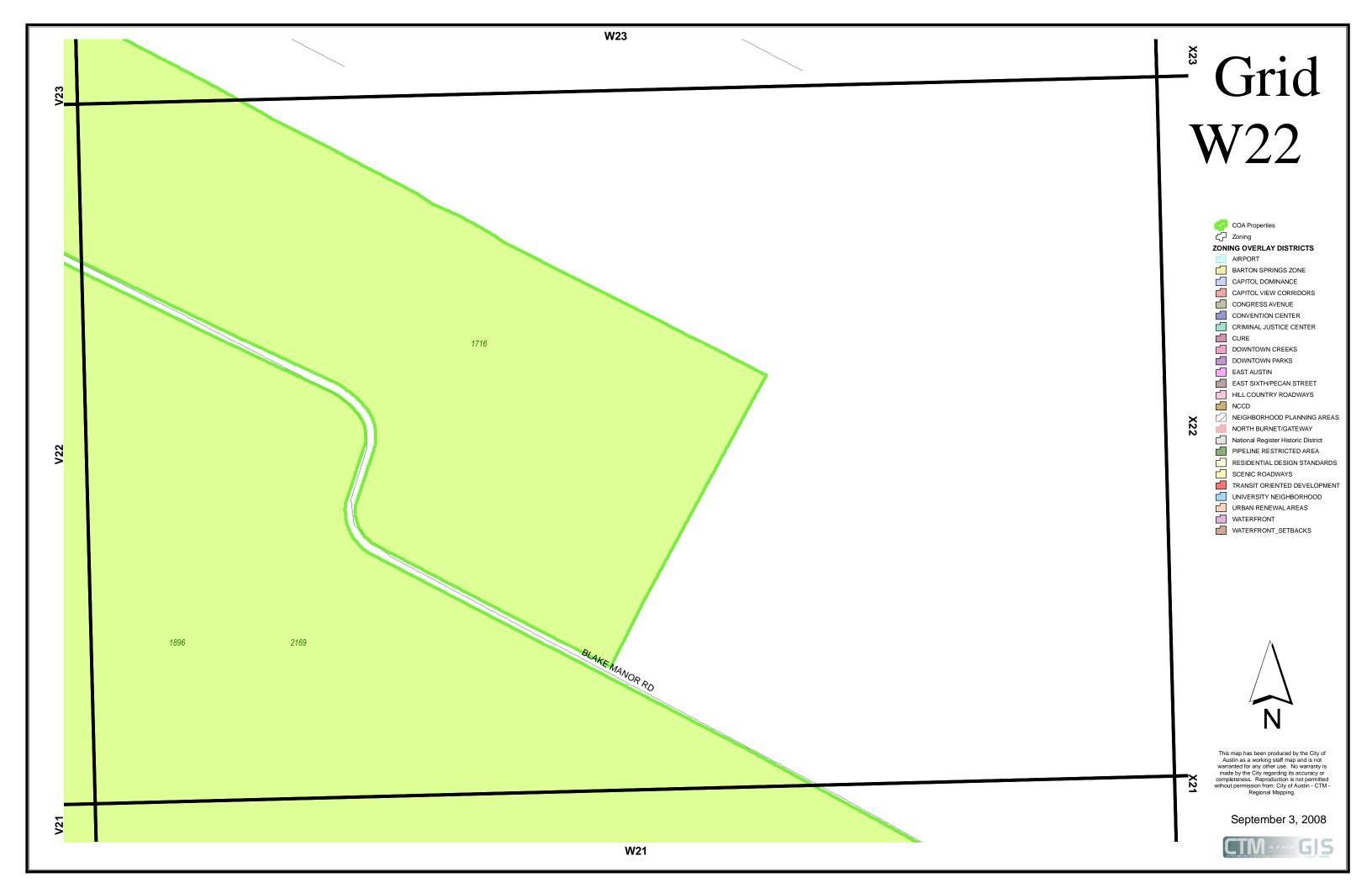


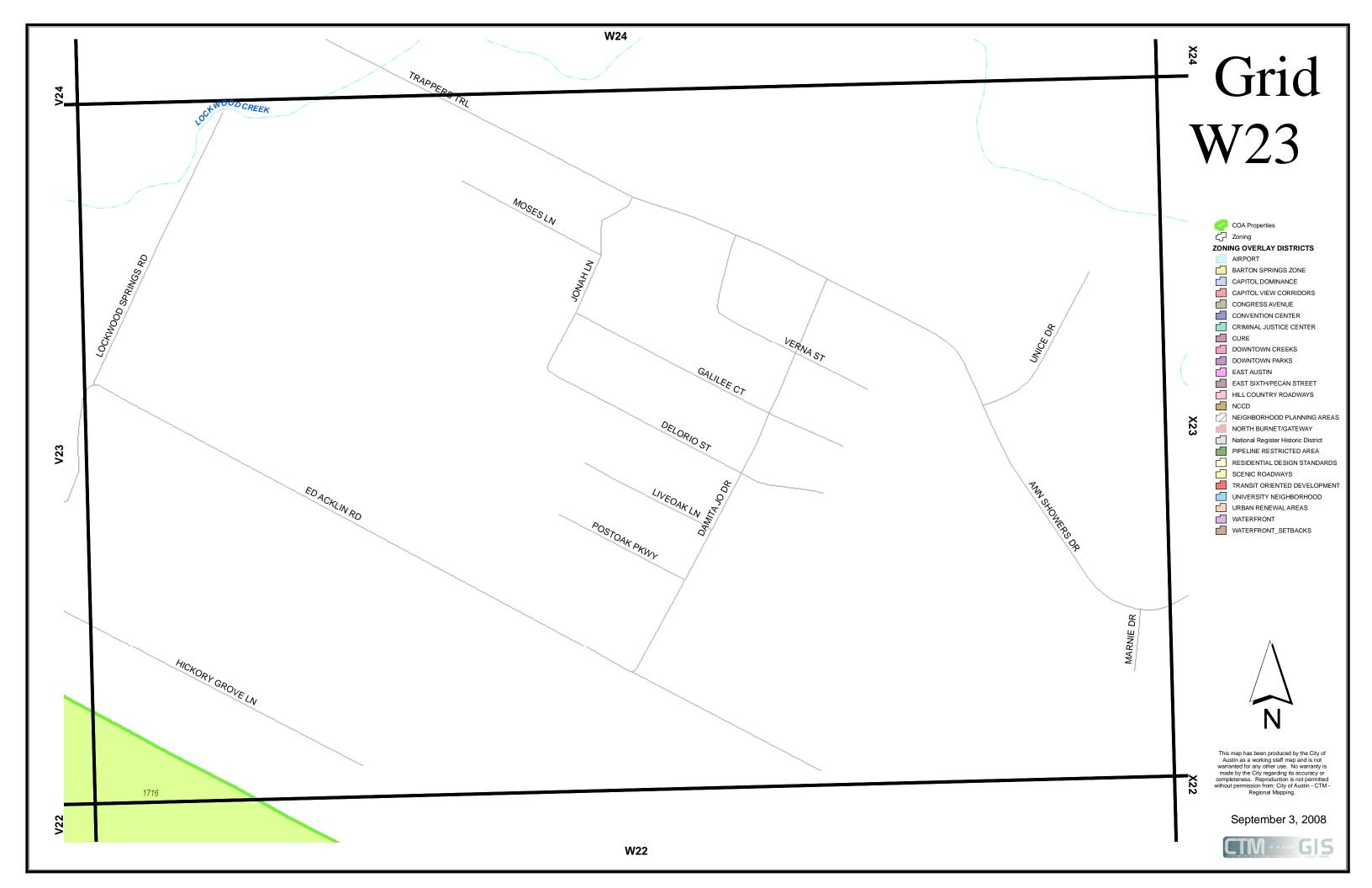


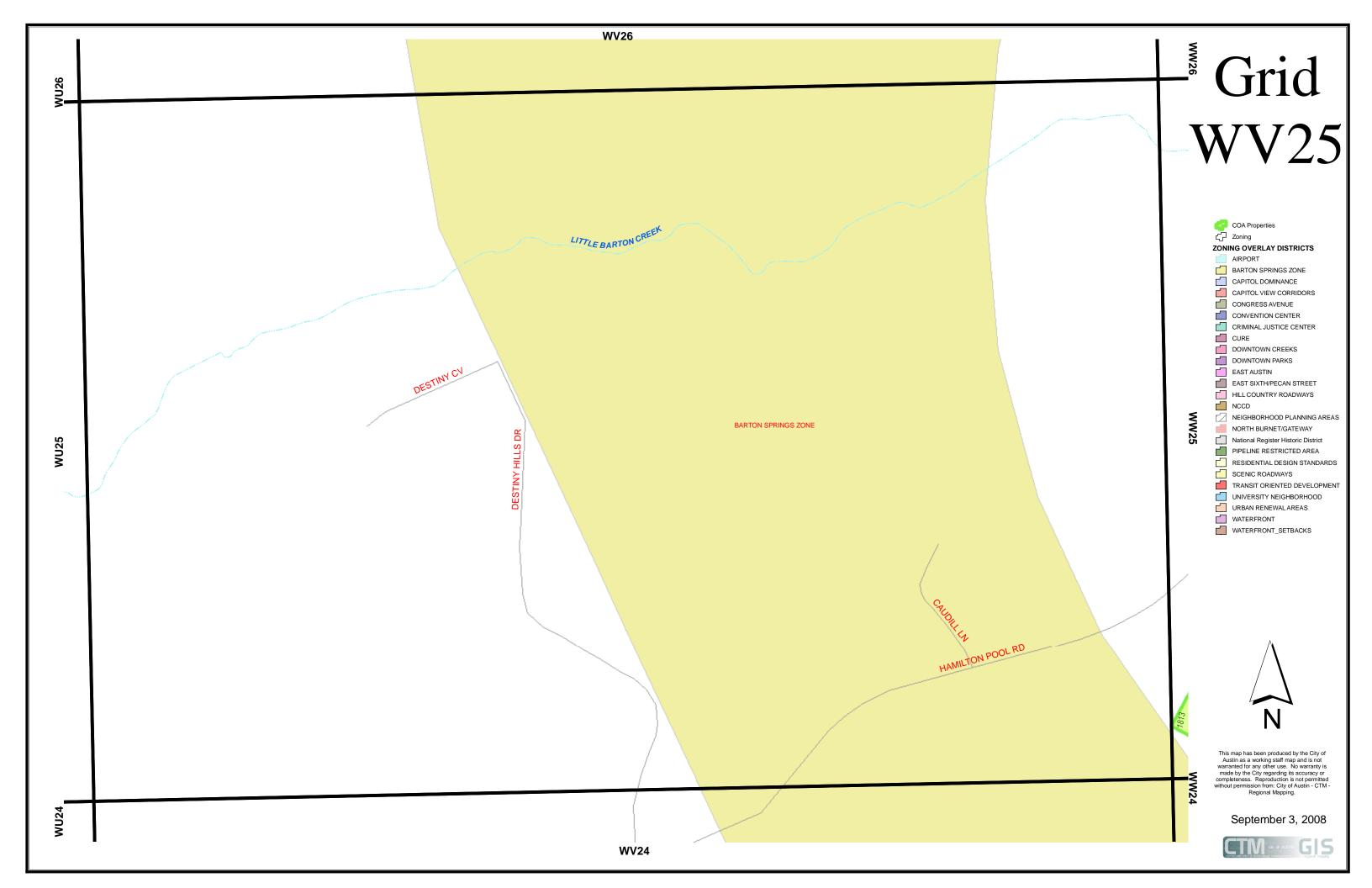


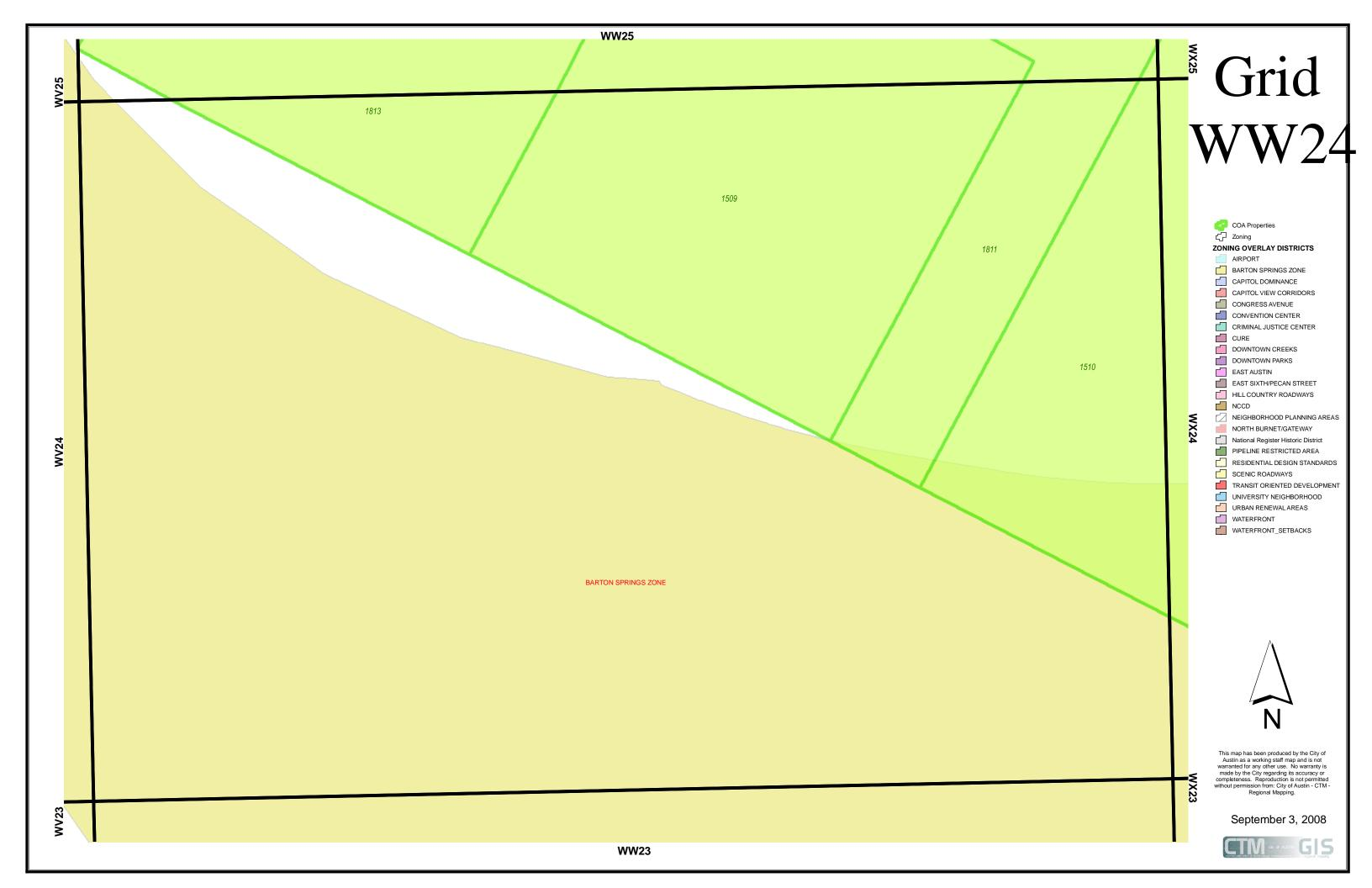




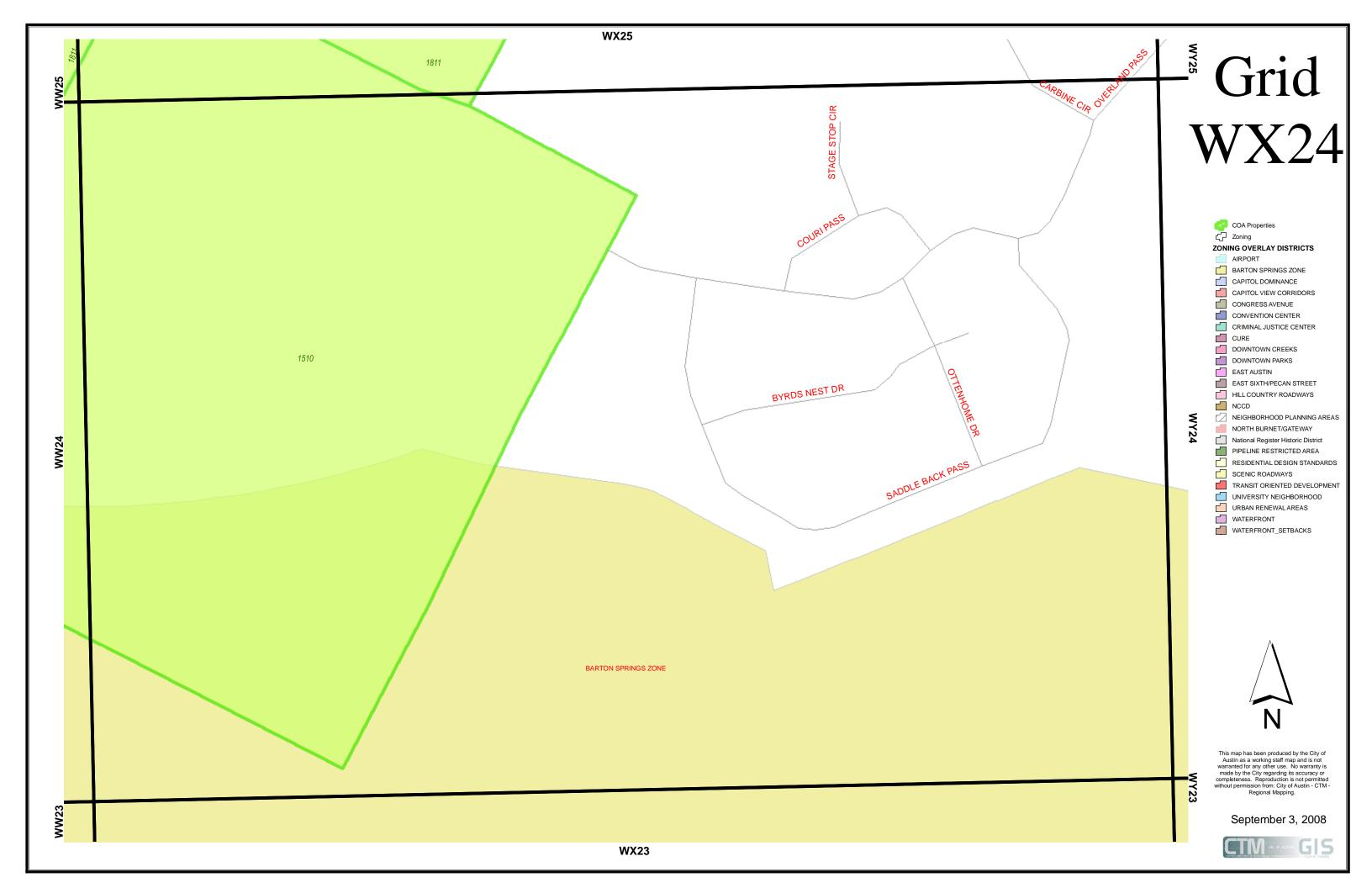


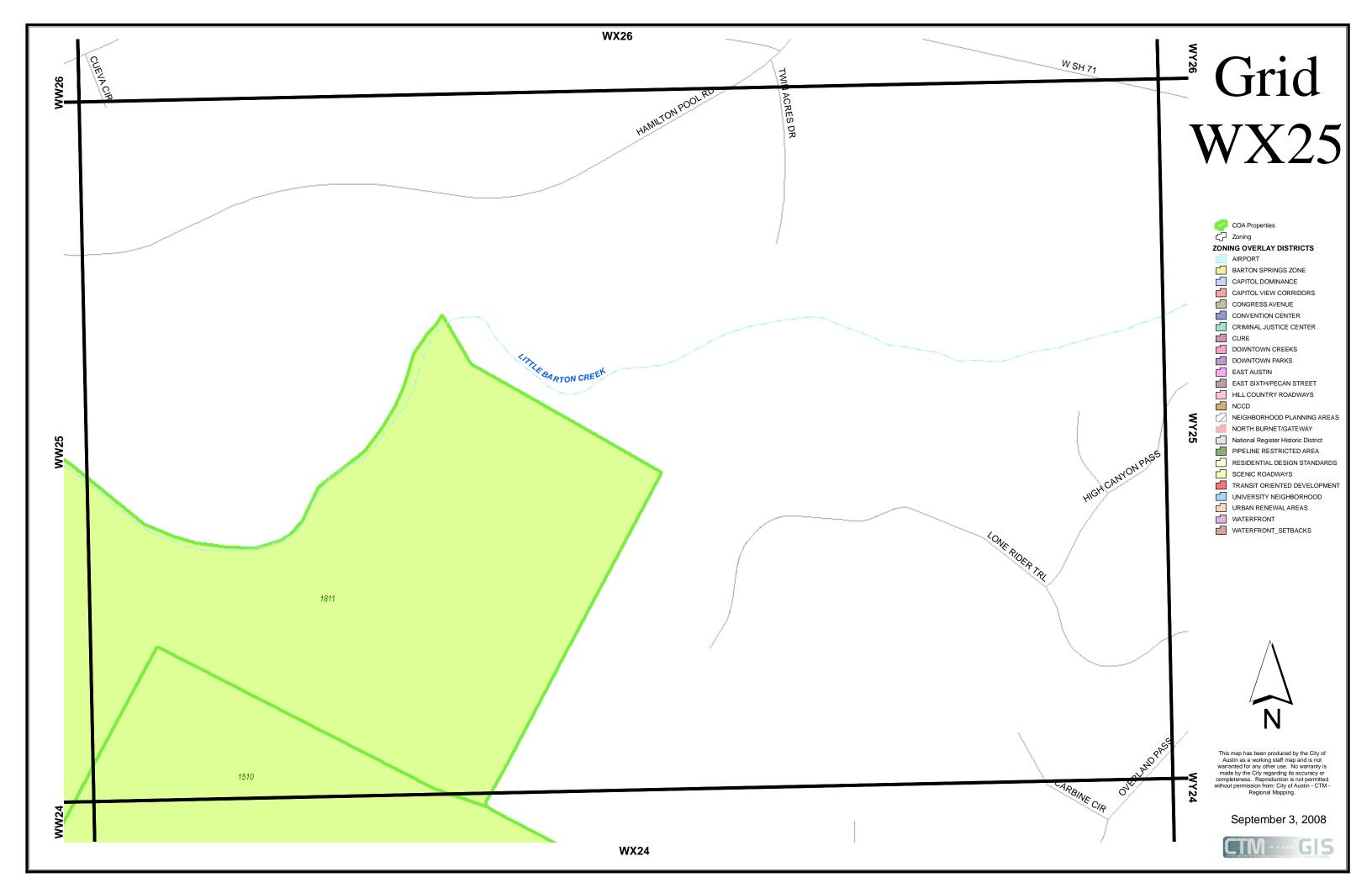




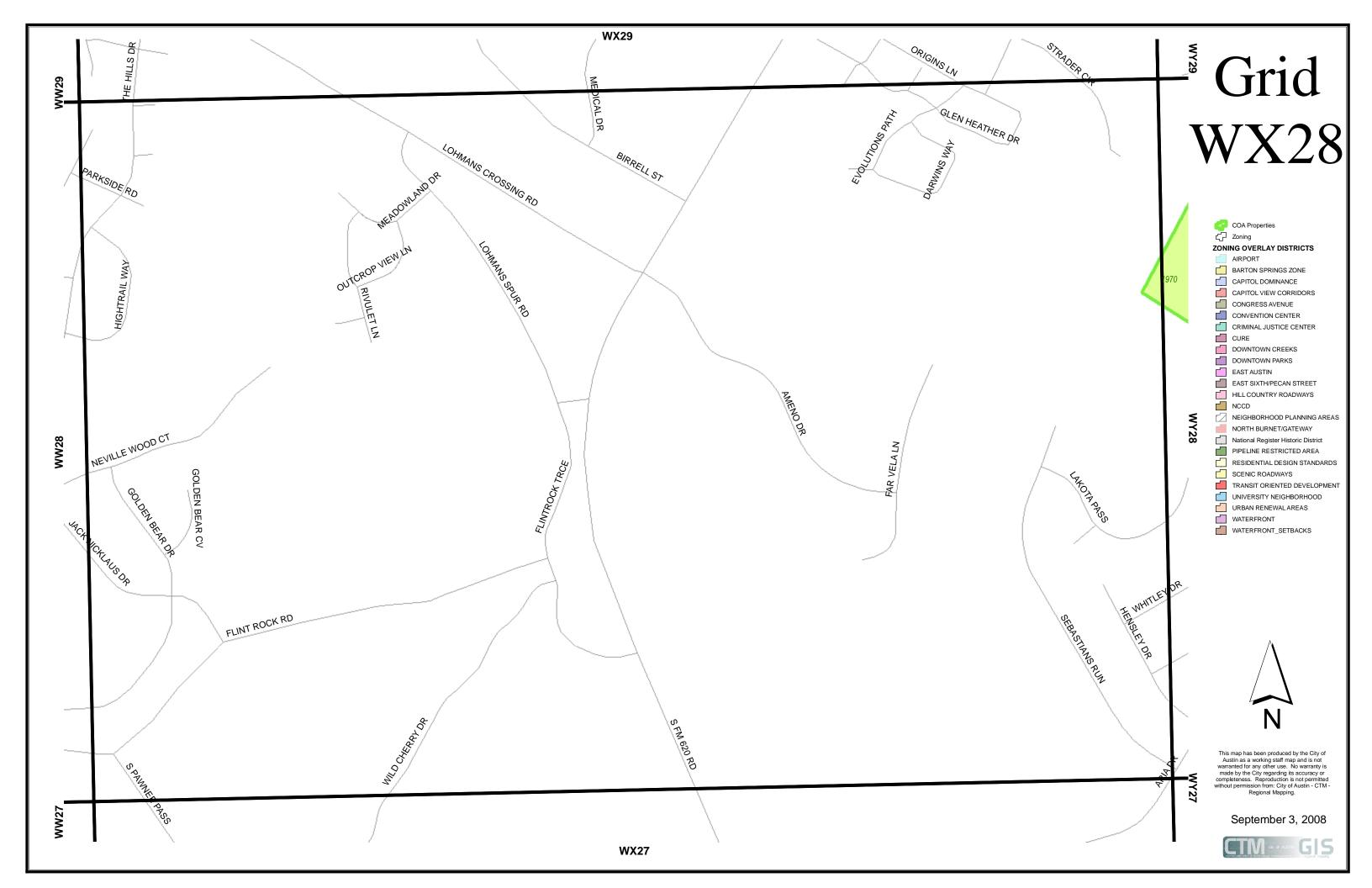


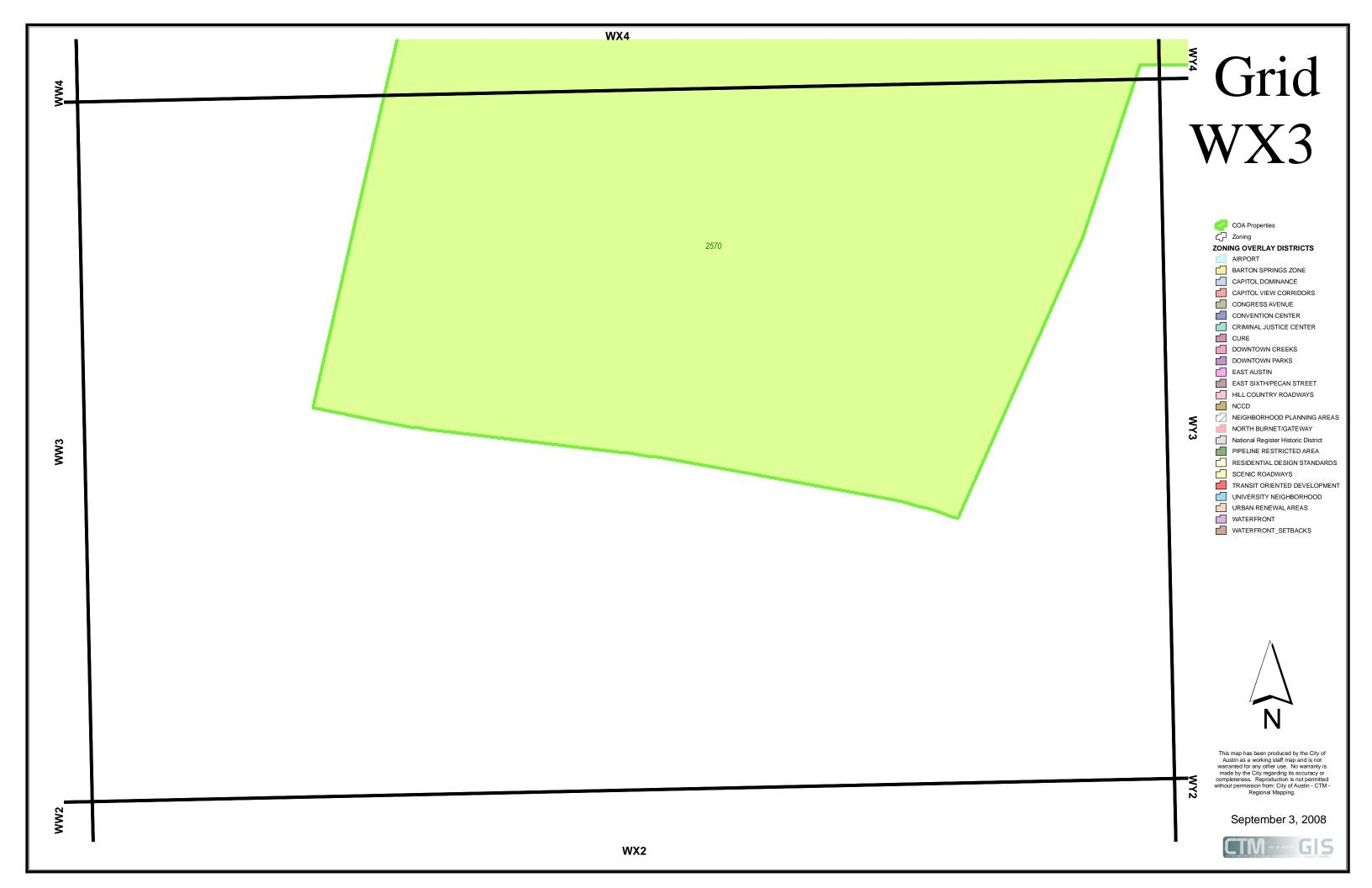




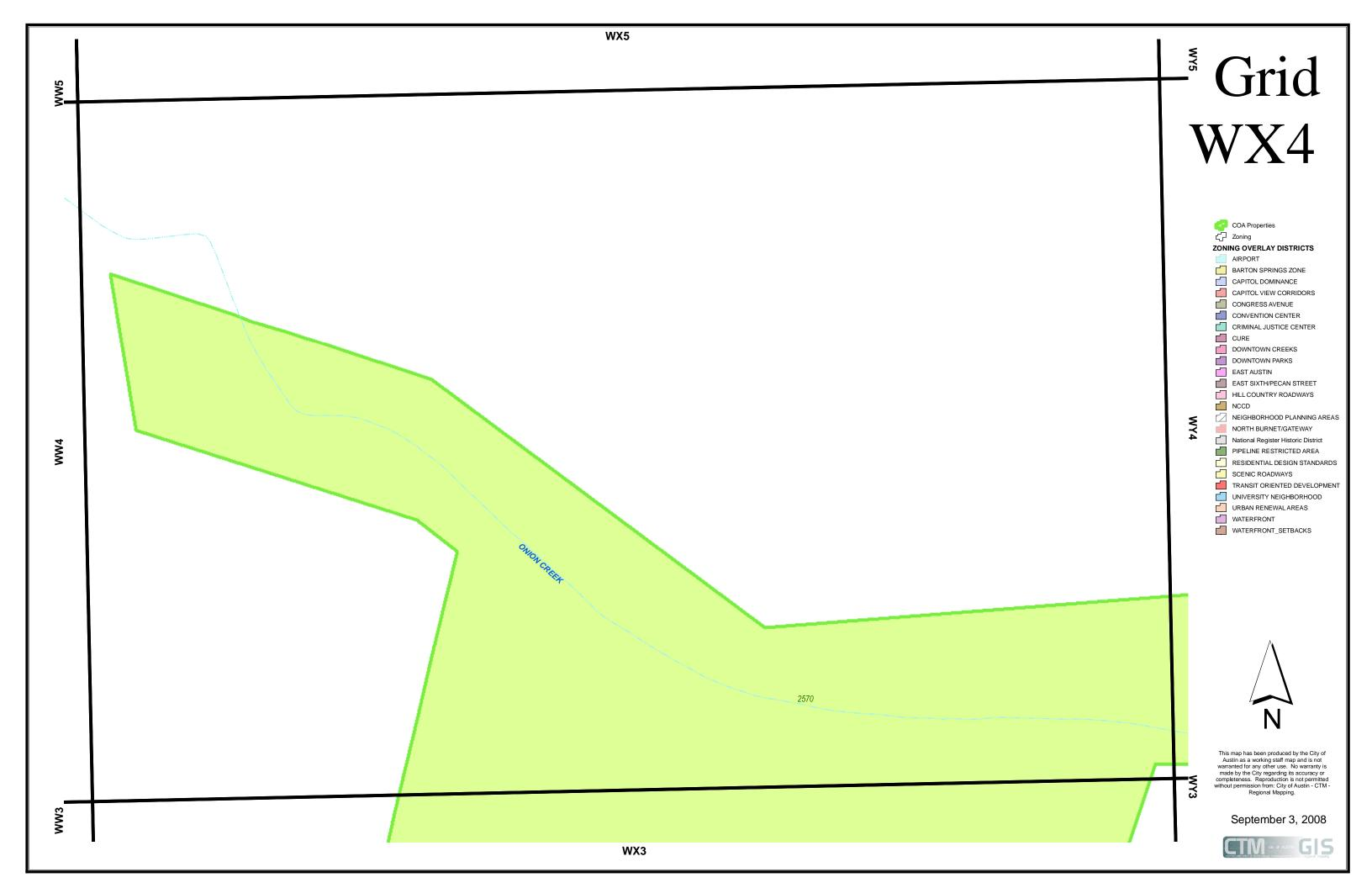


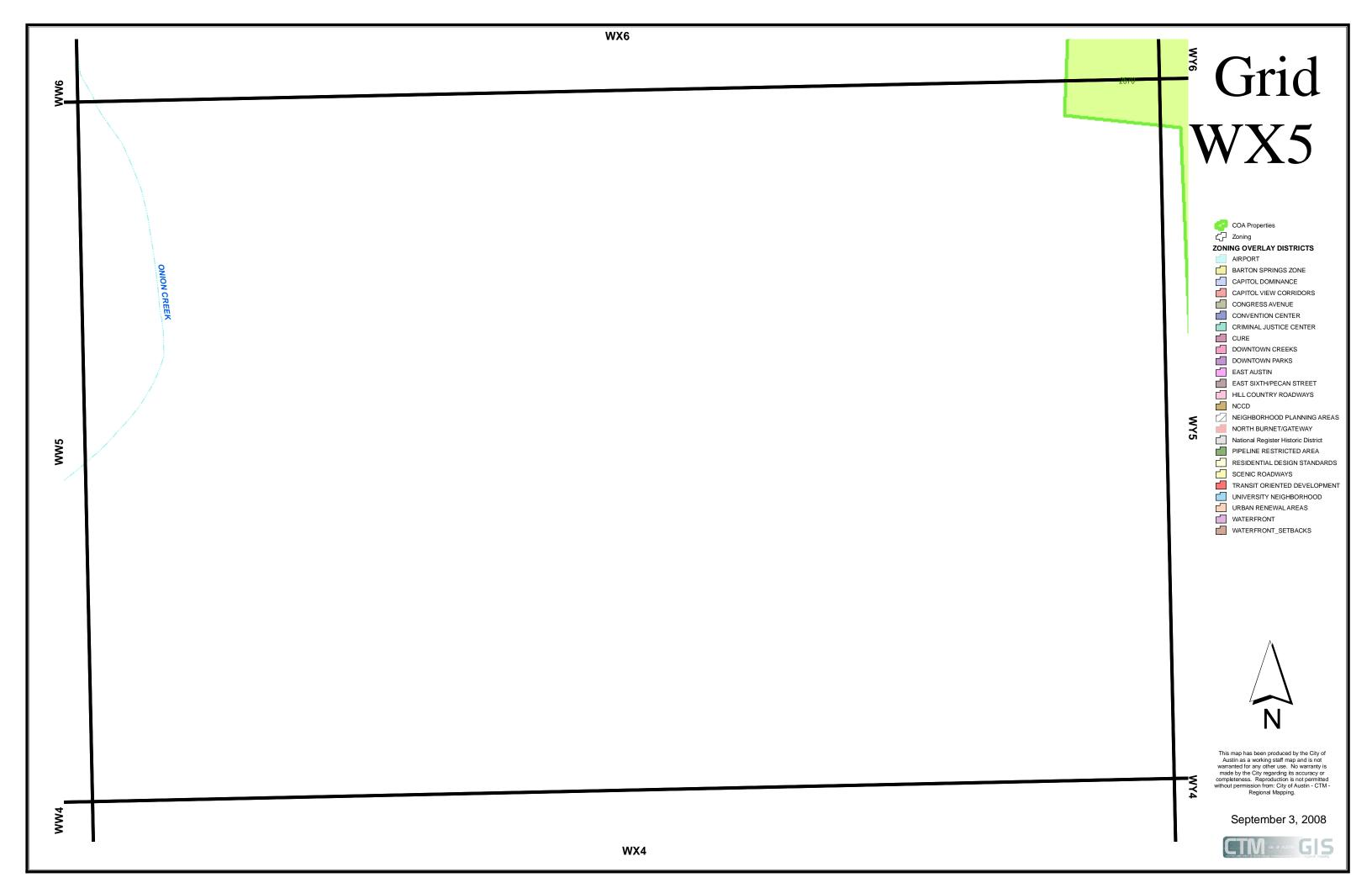


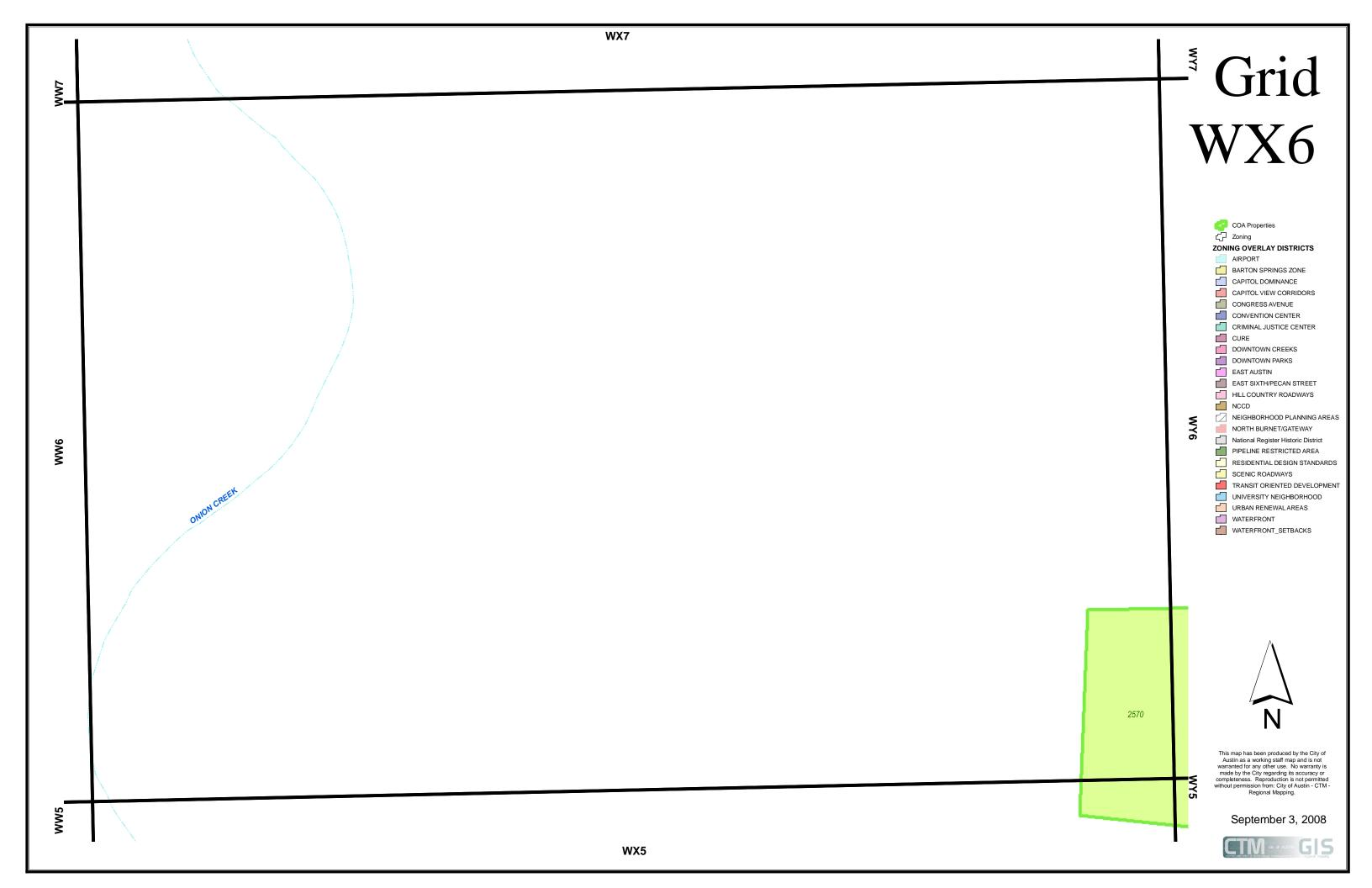


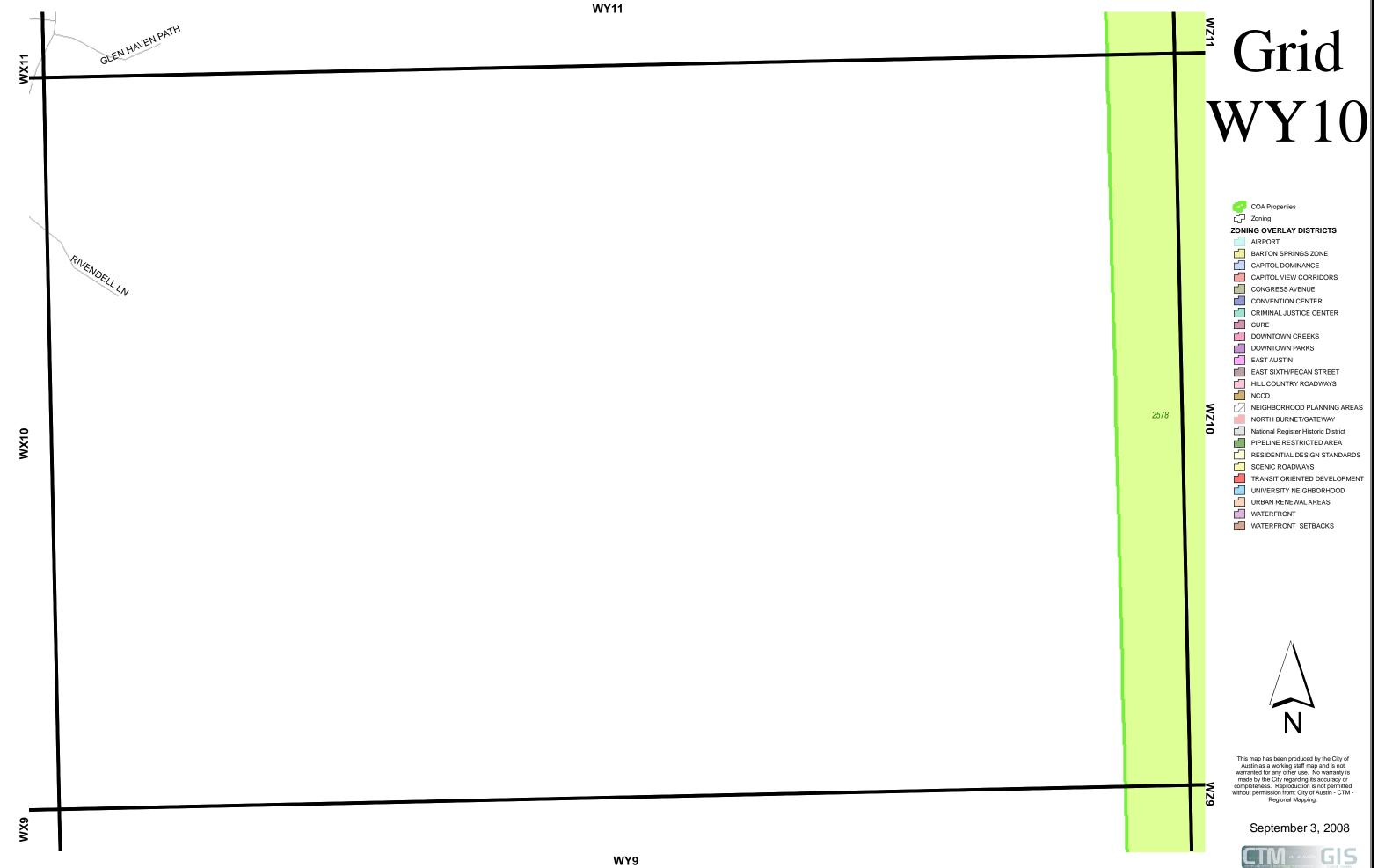


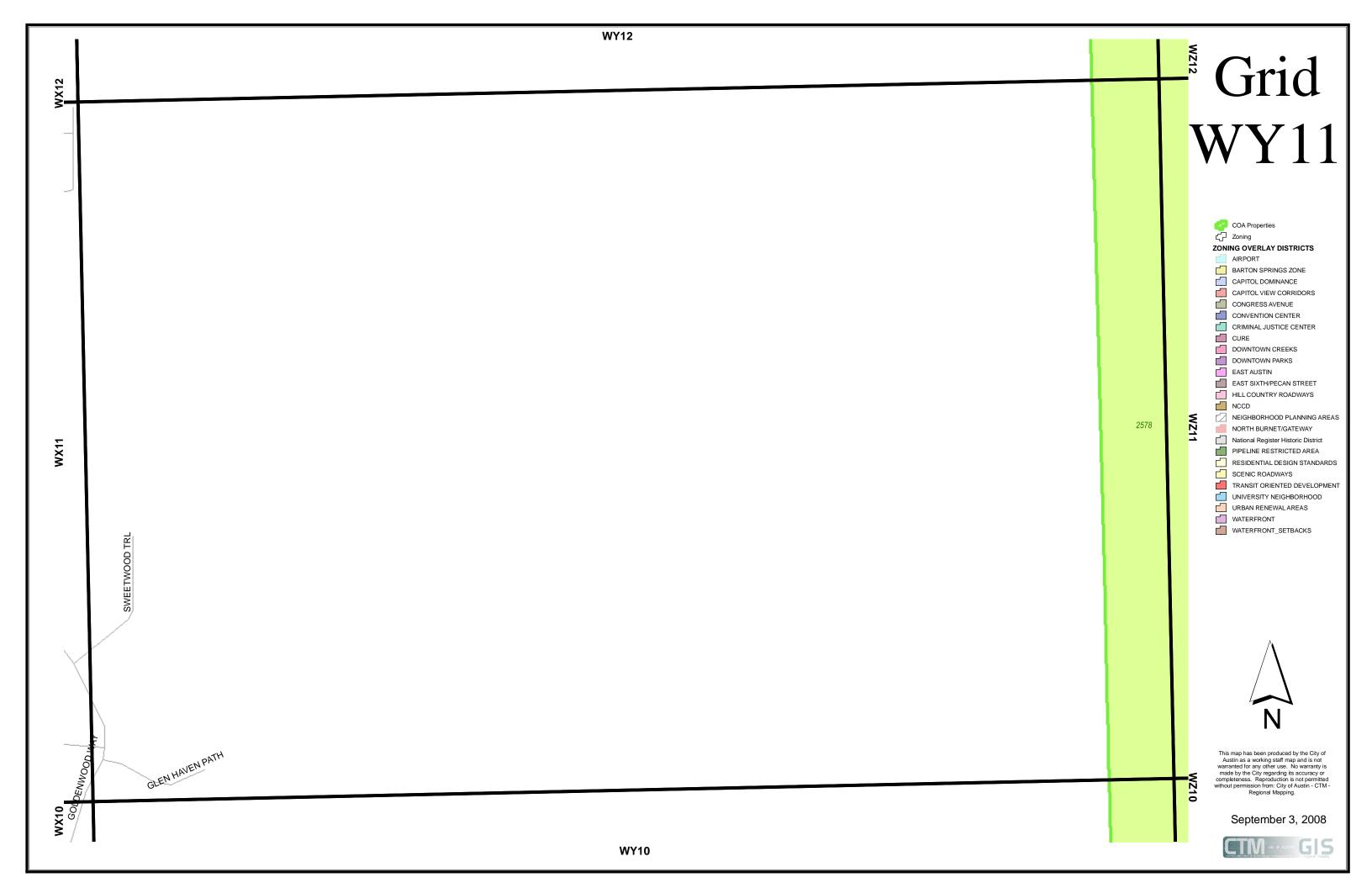




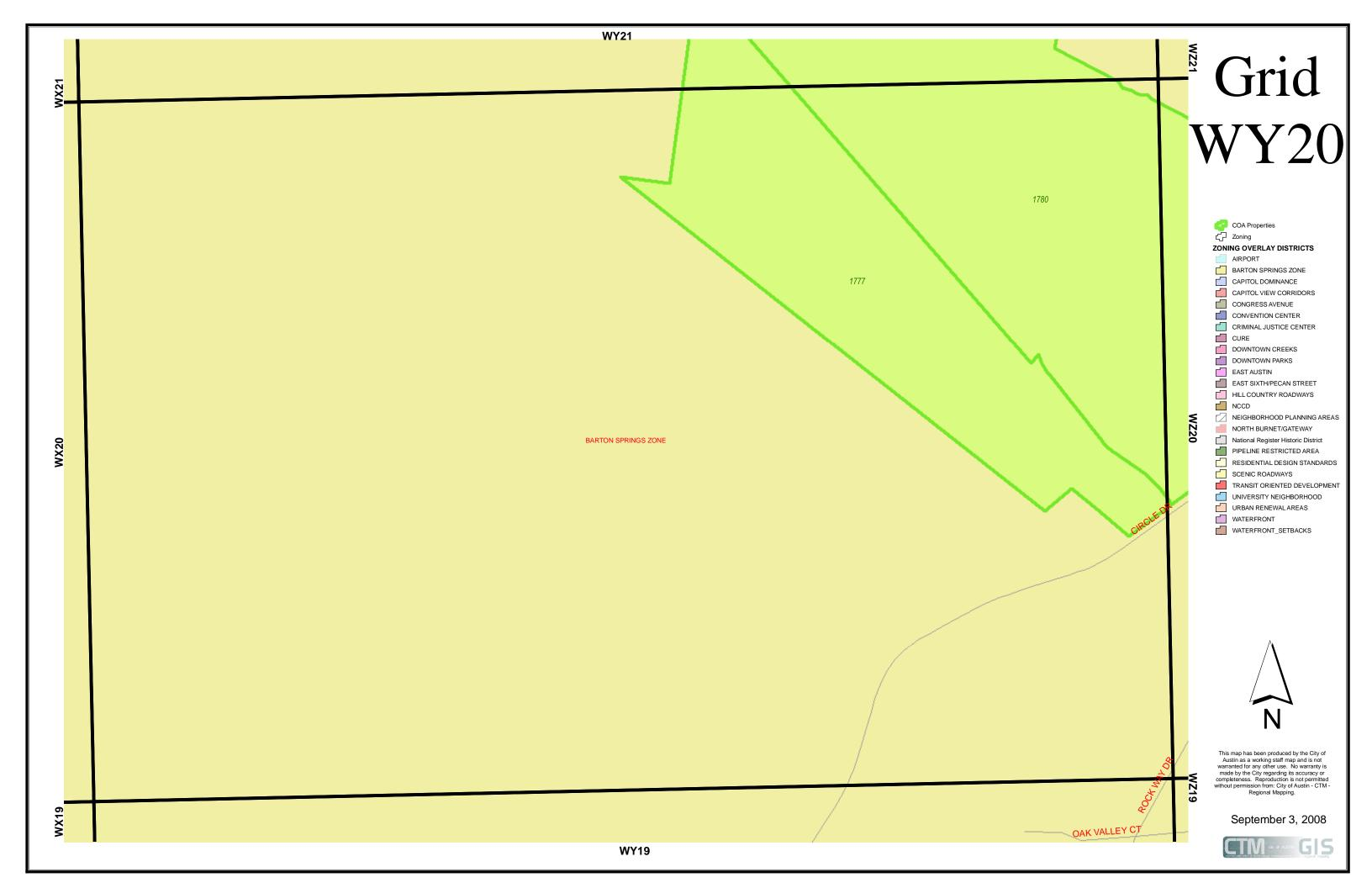


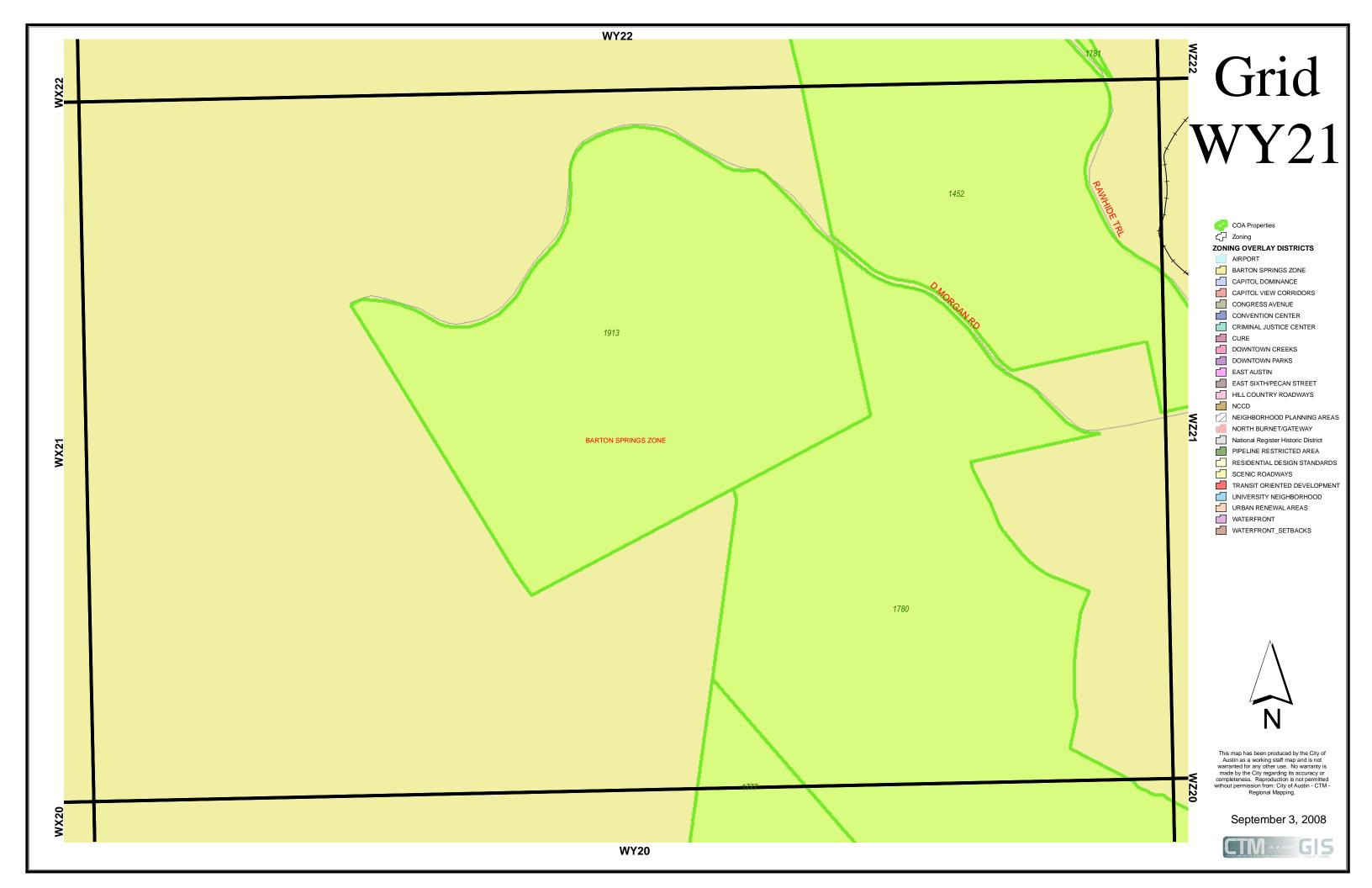


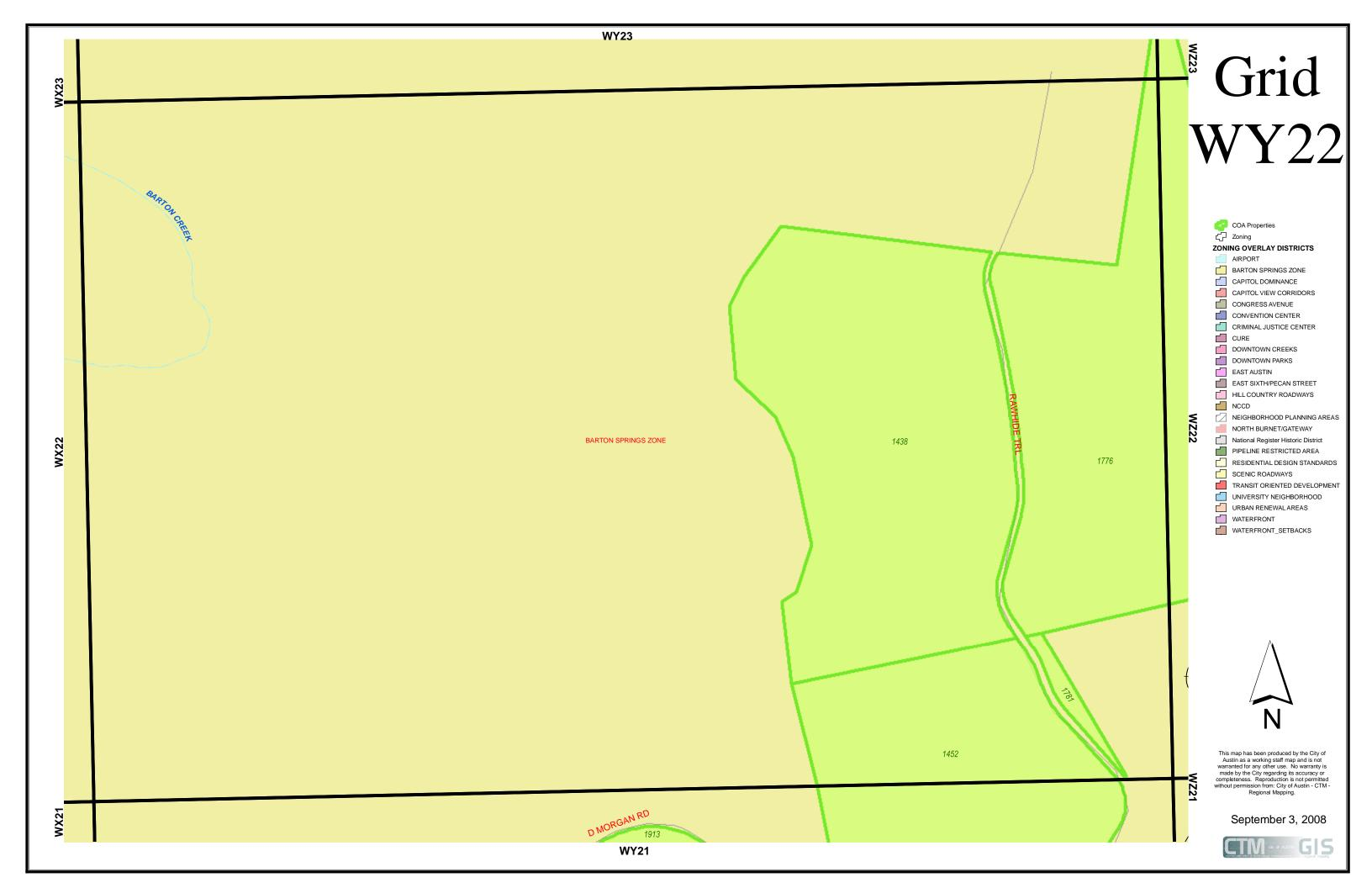


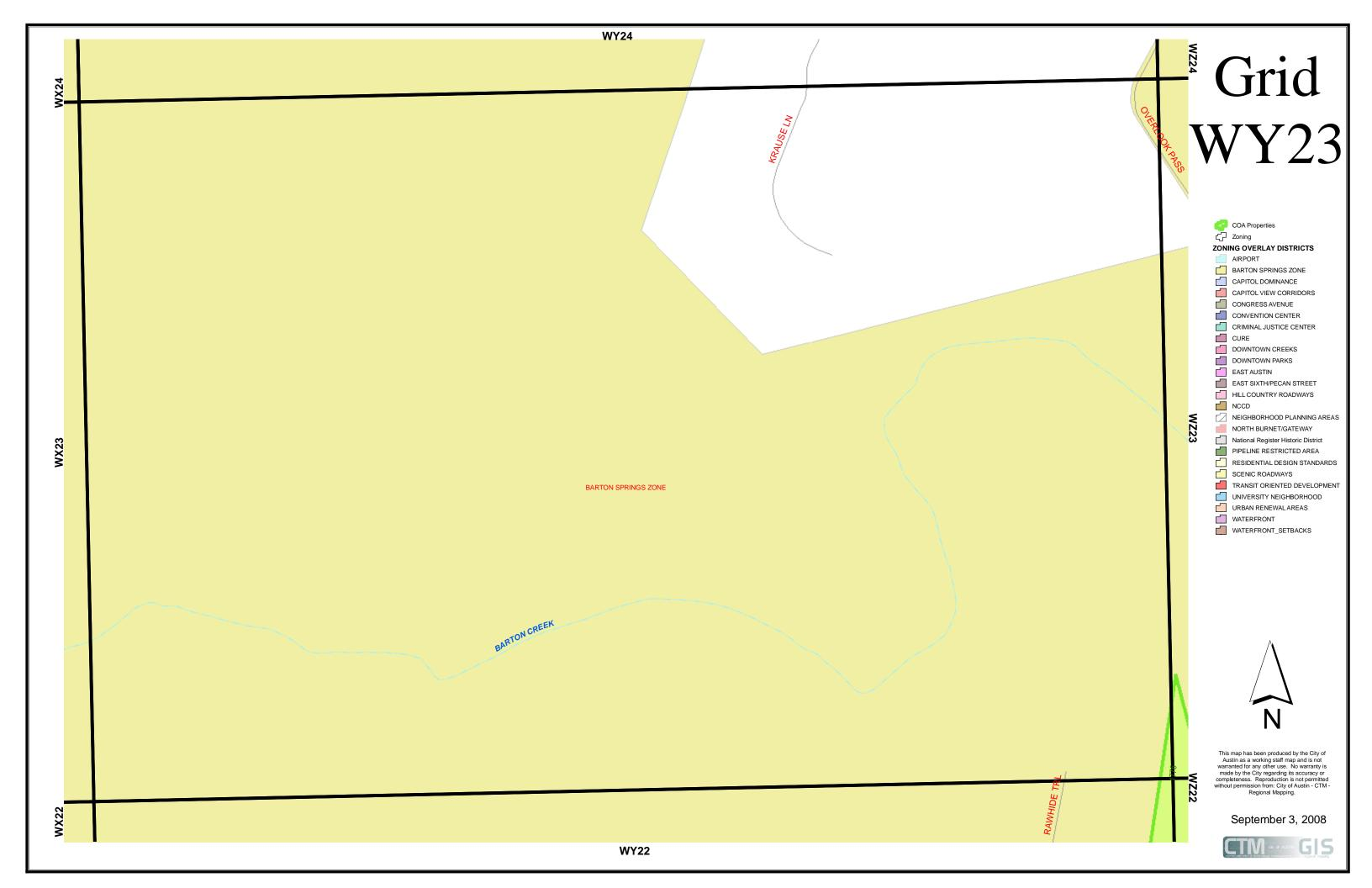




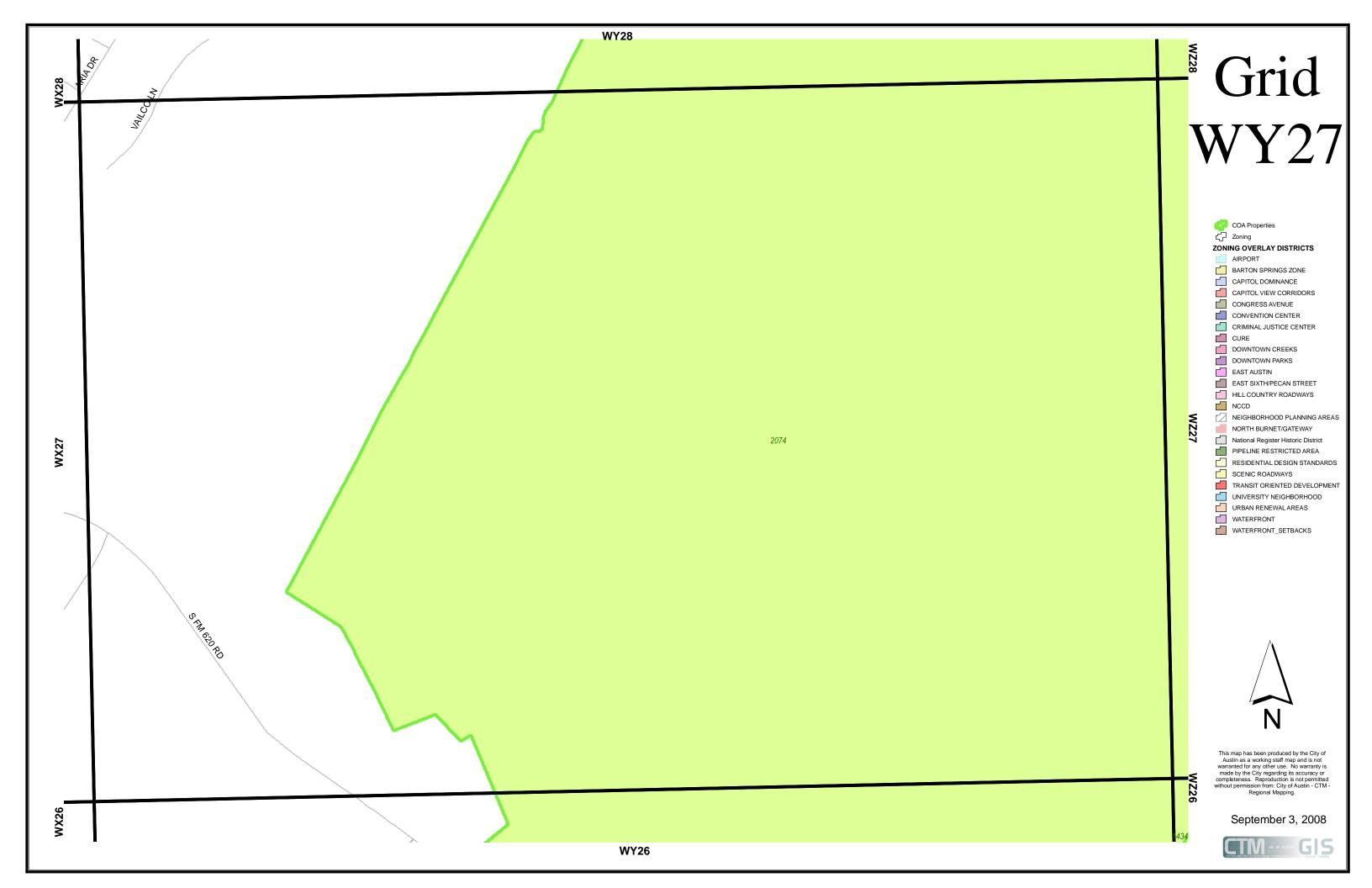




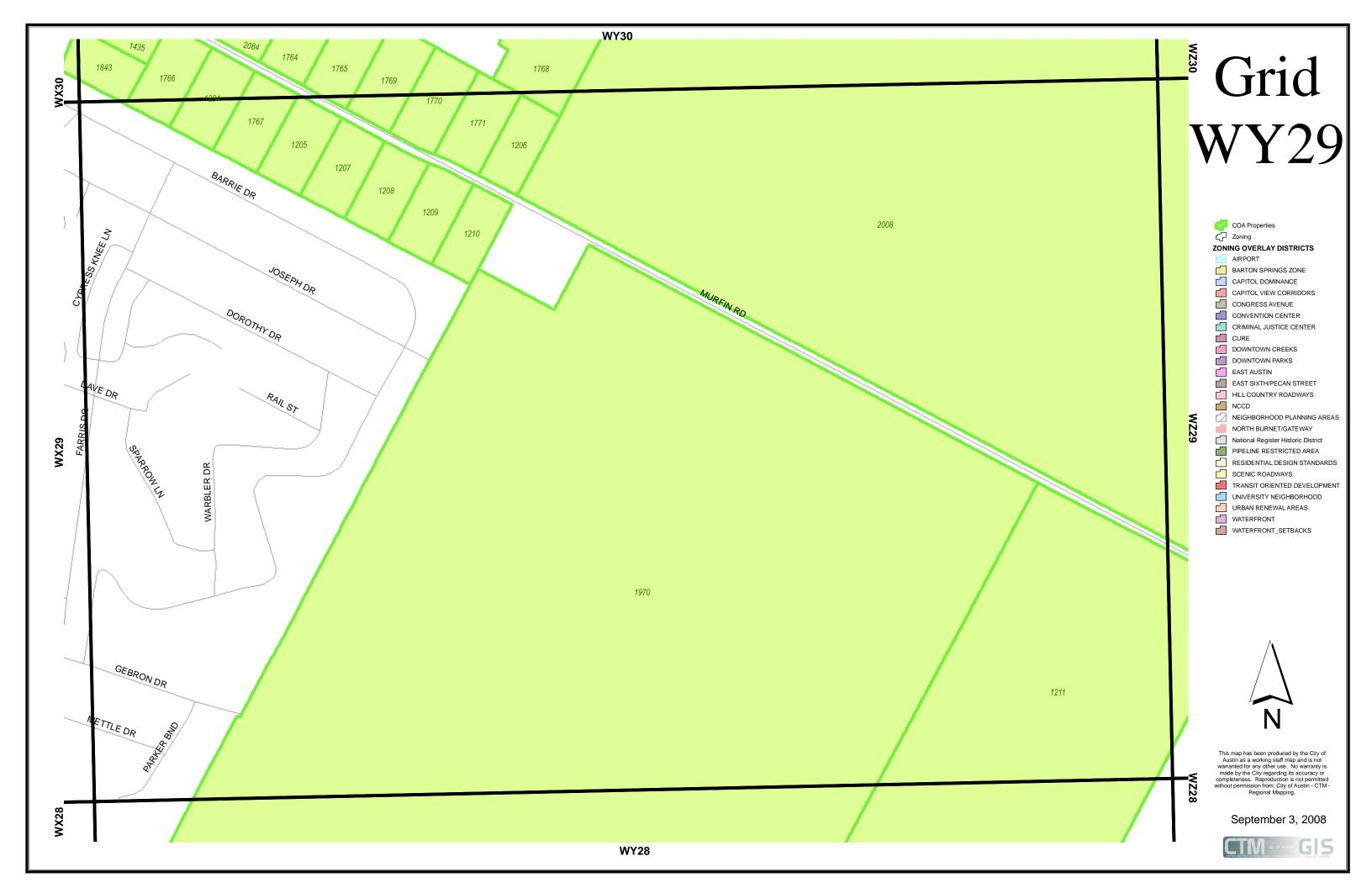


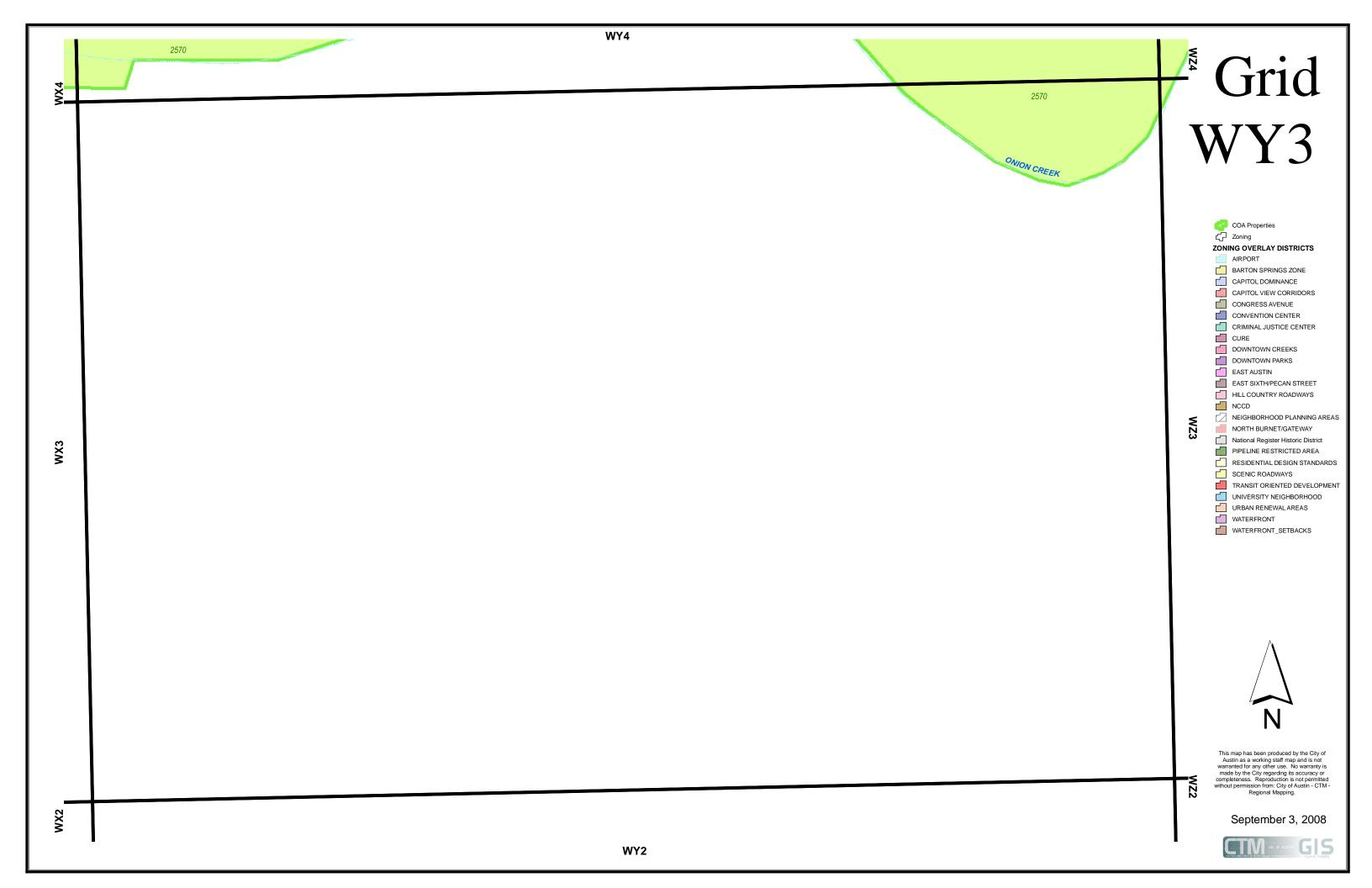




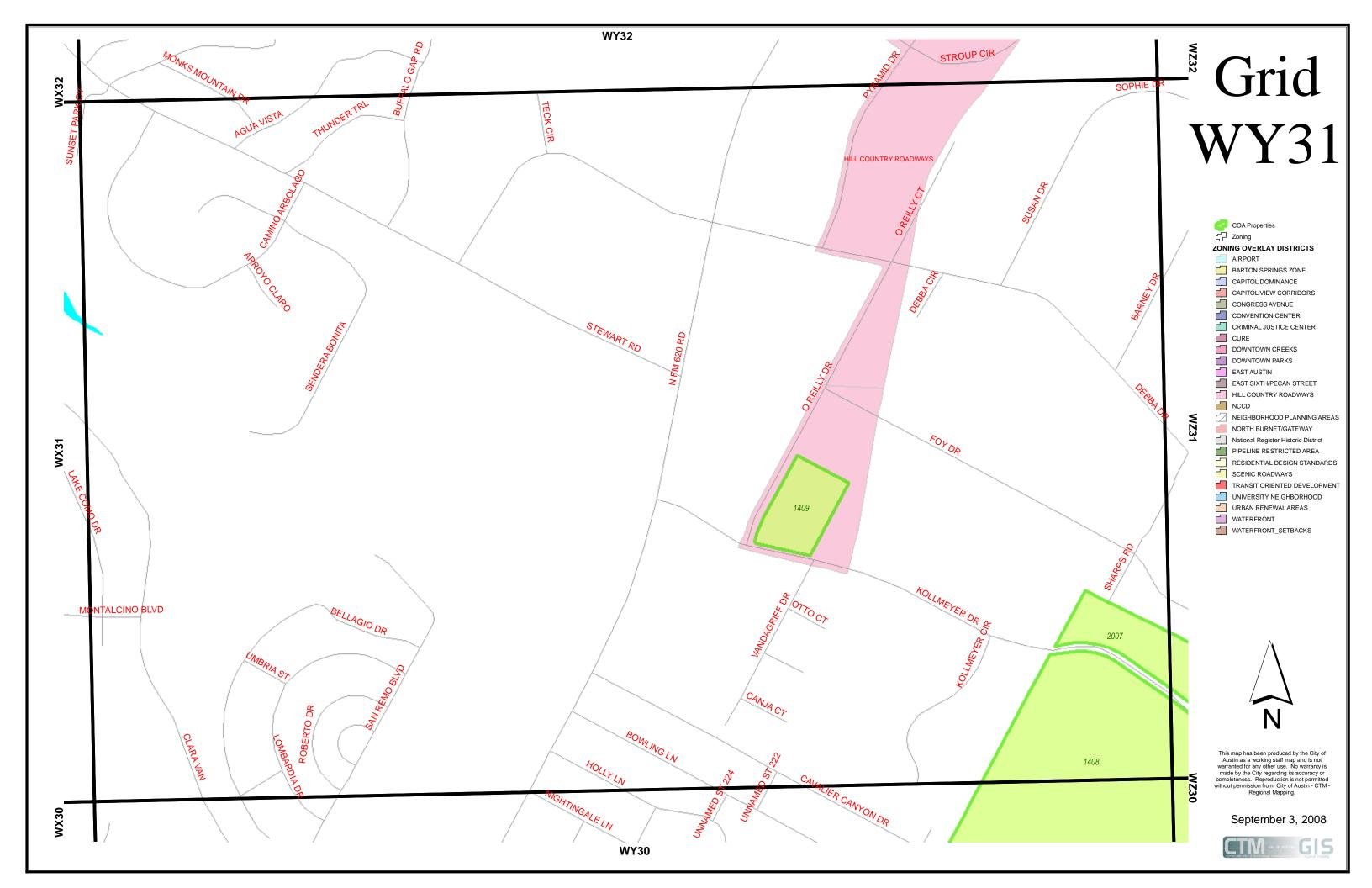


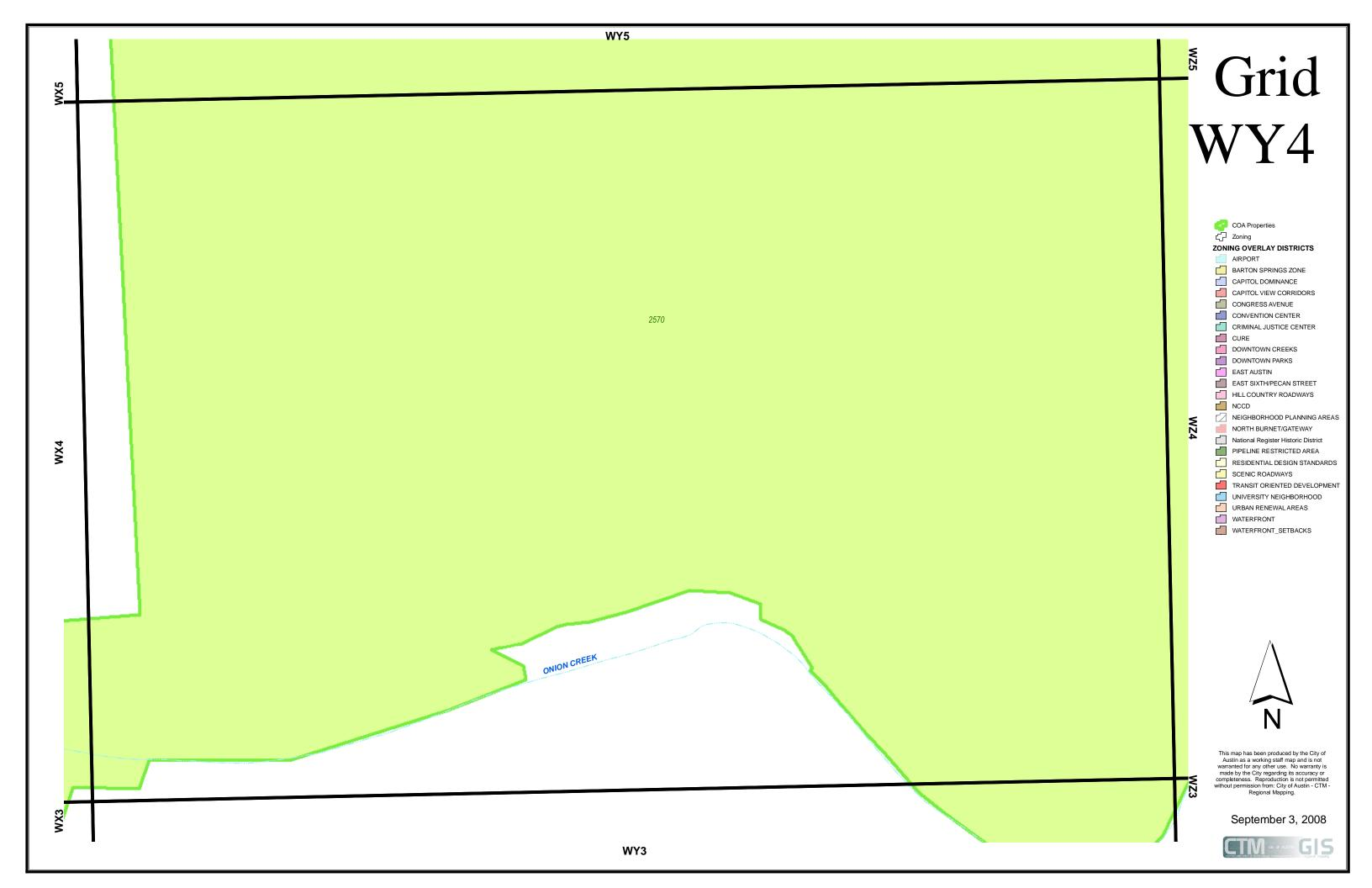


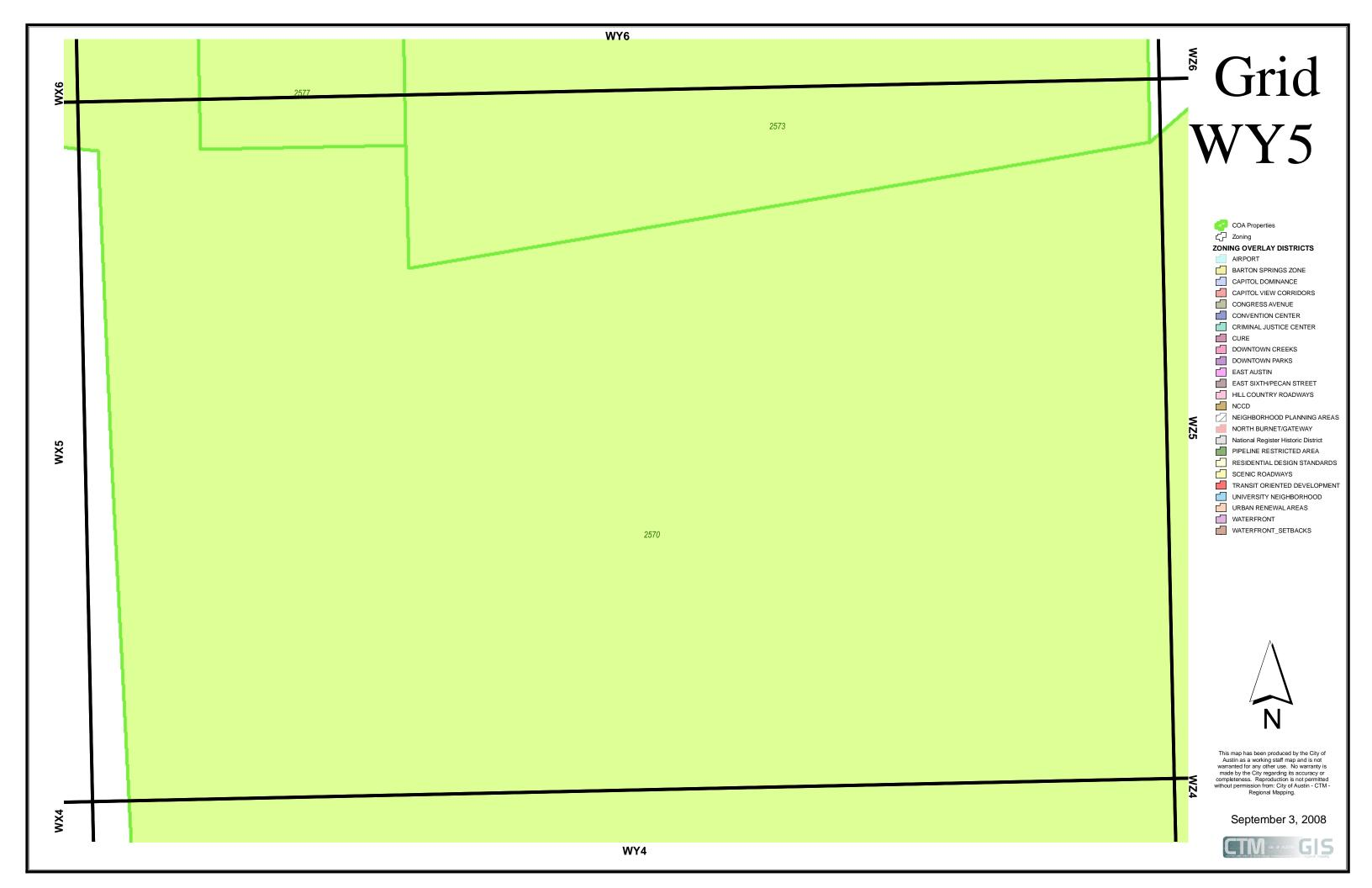


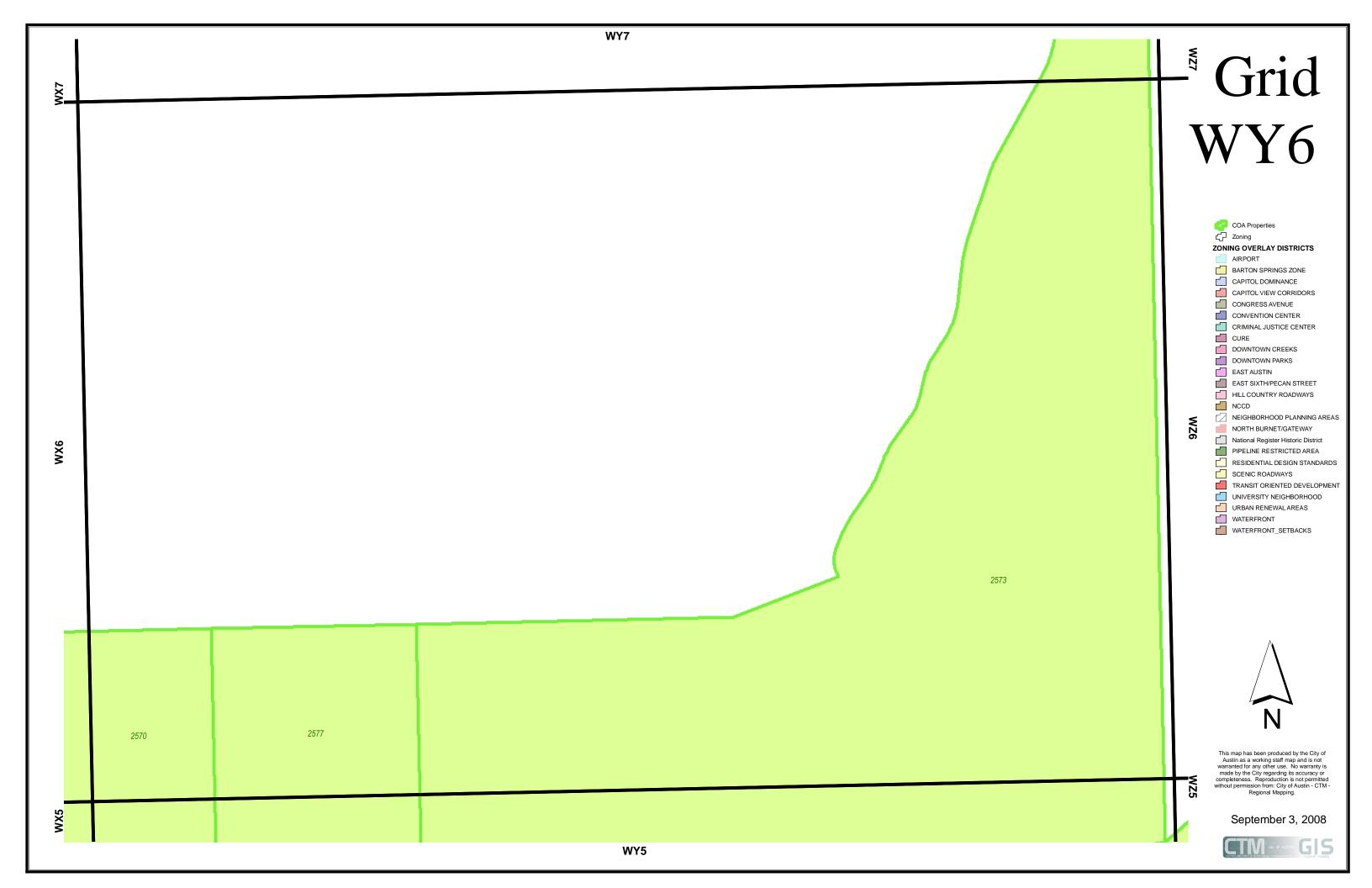






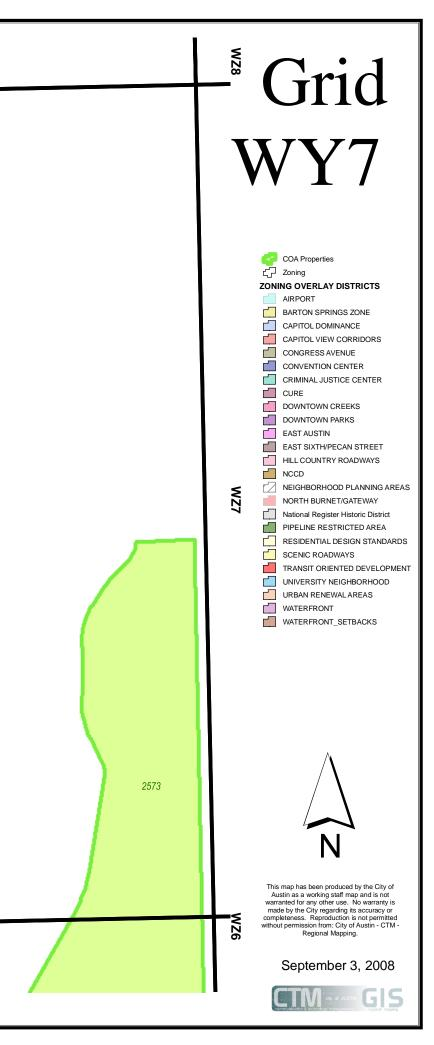


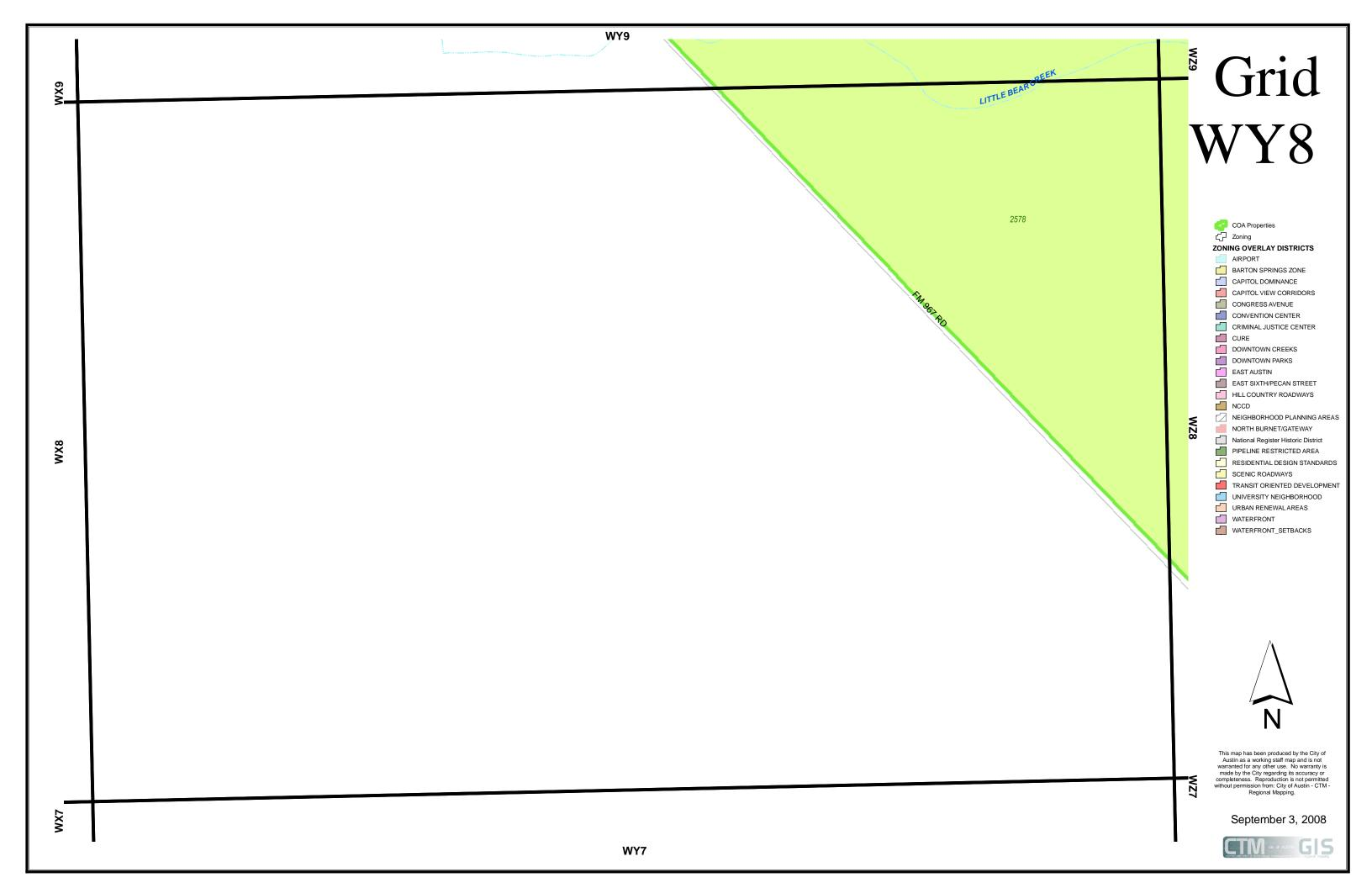


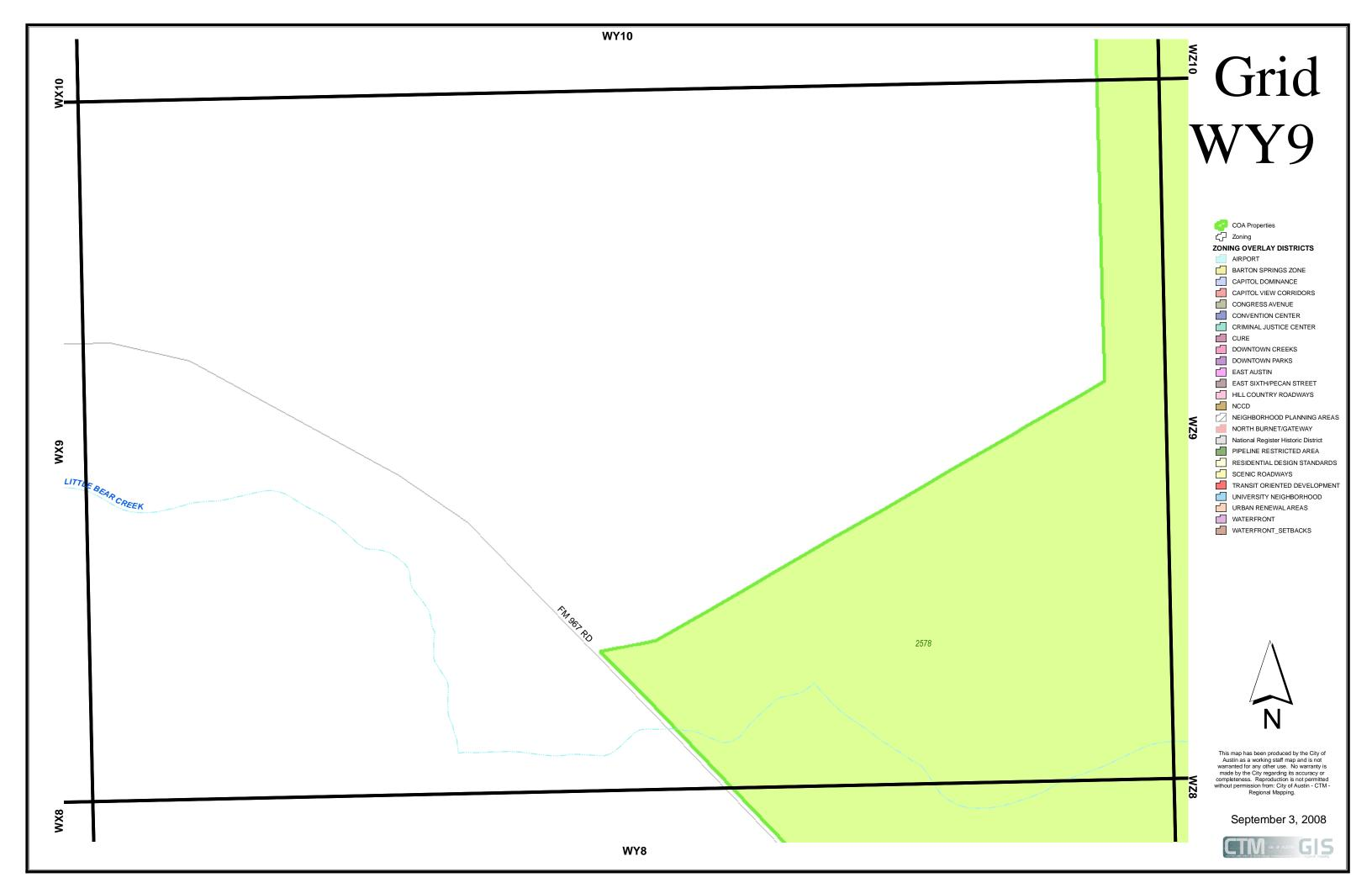


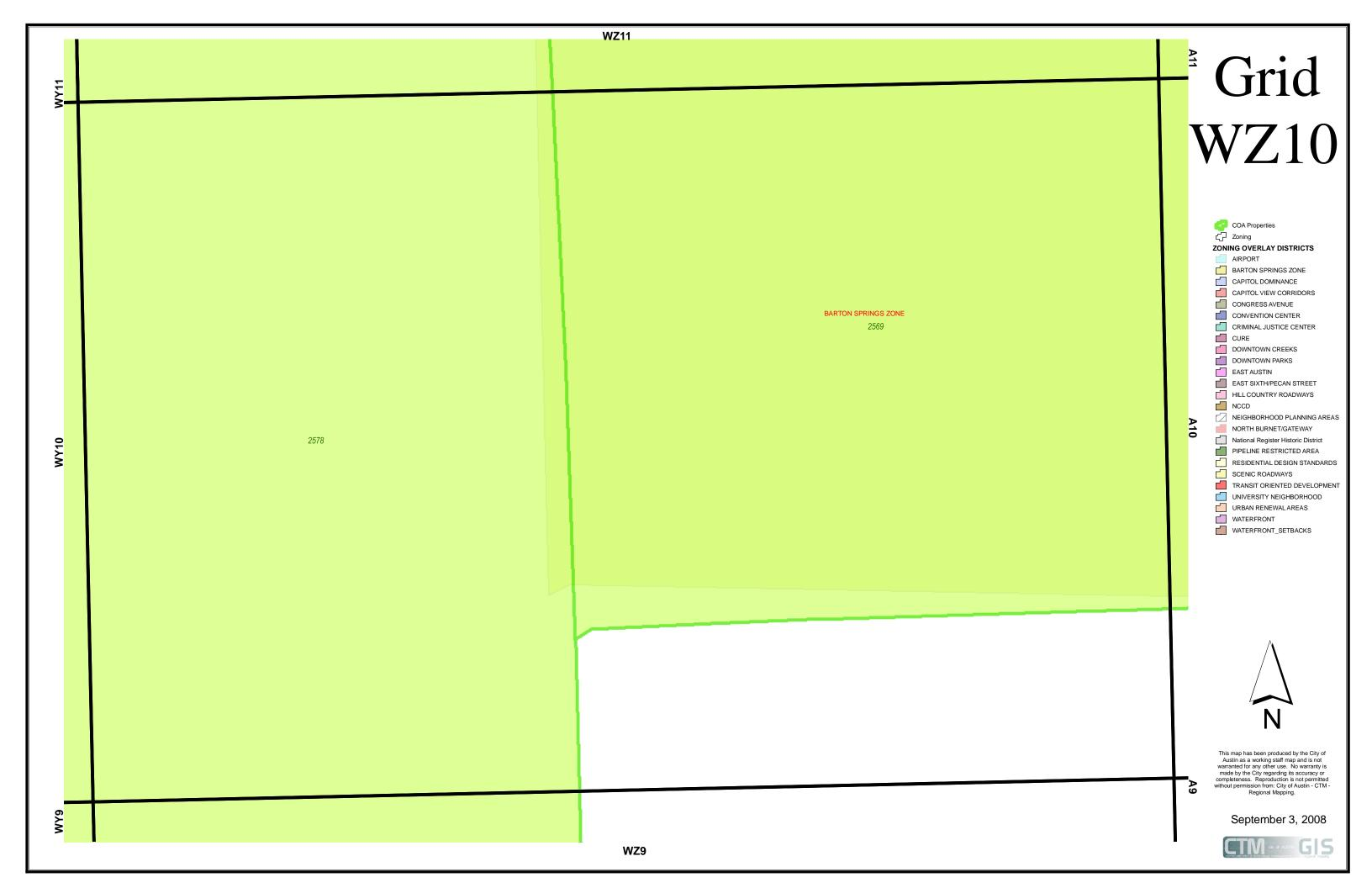
	WTO	
WX8		
WX7		
Ň		
X6		

WY8

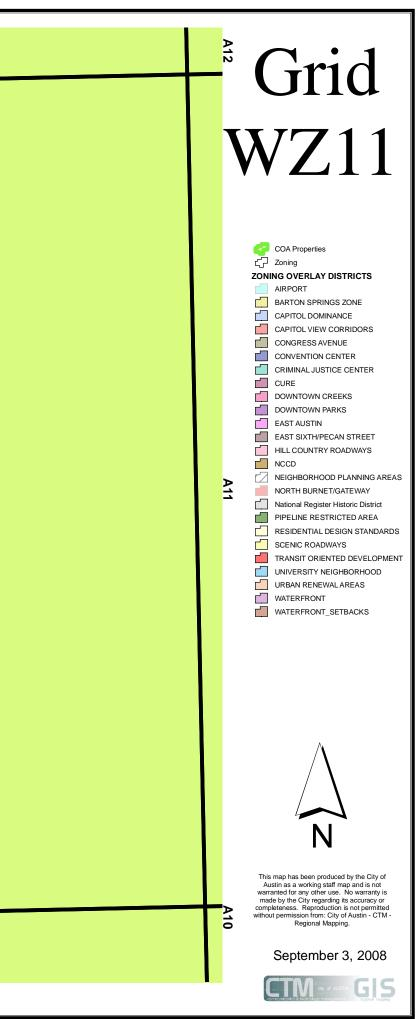


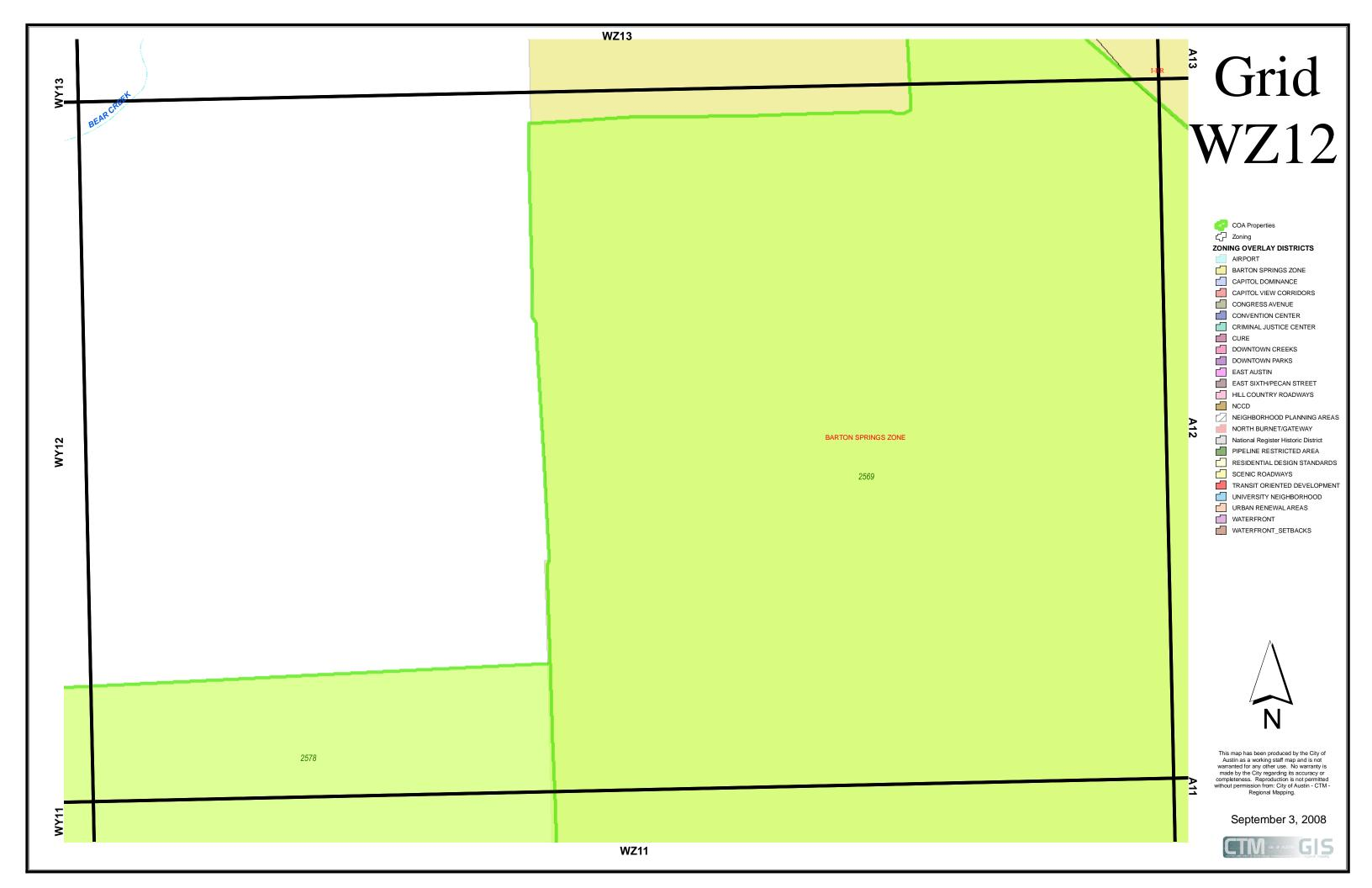




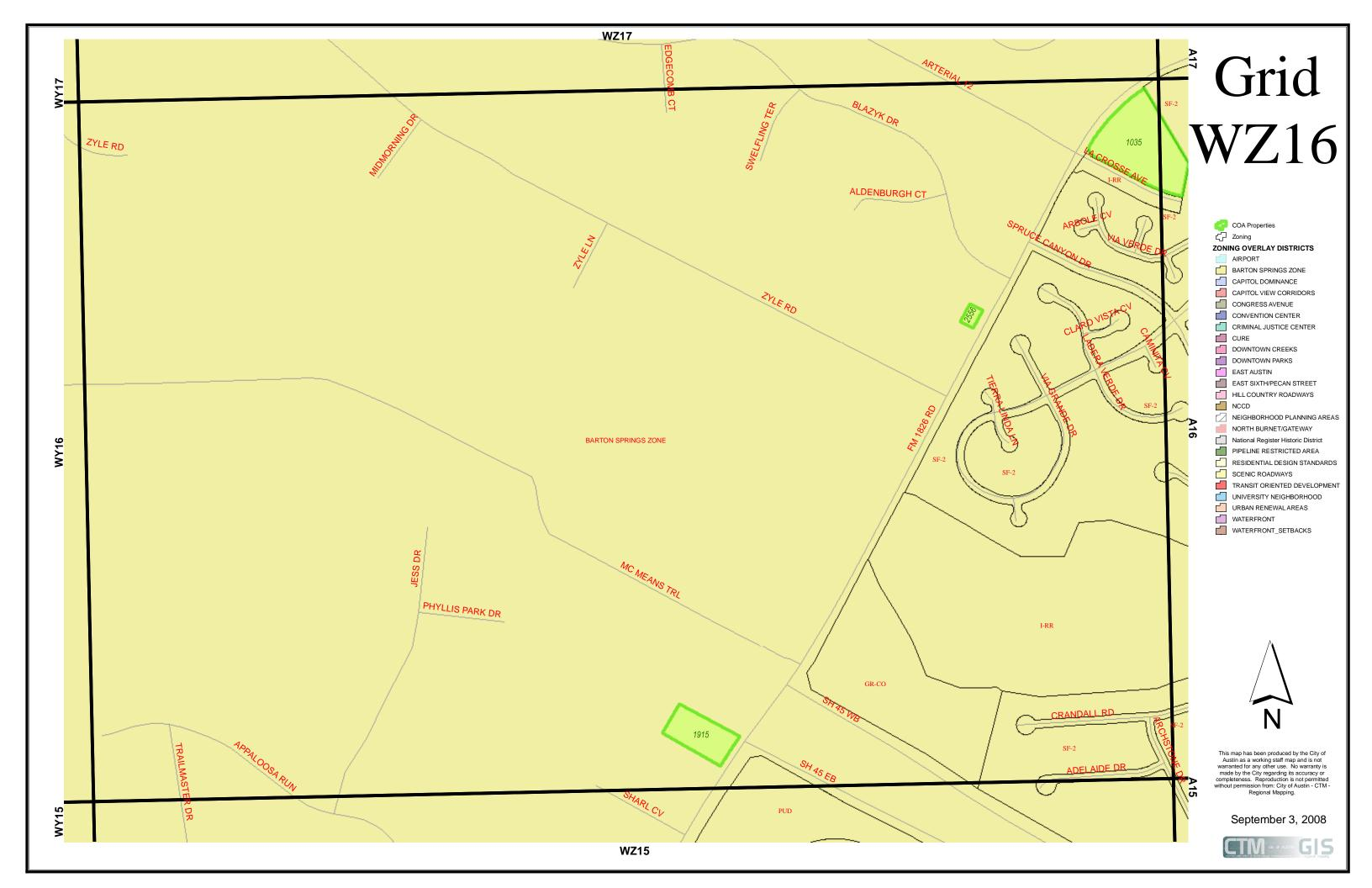


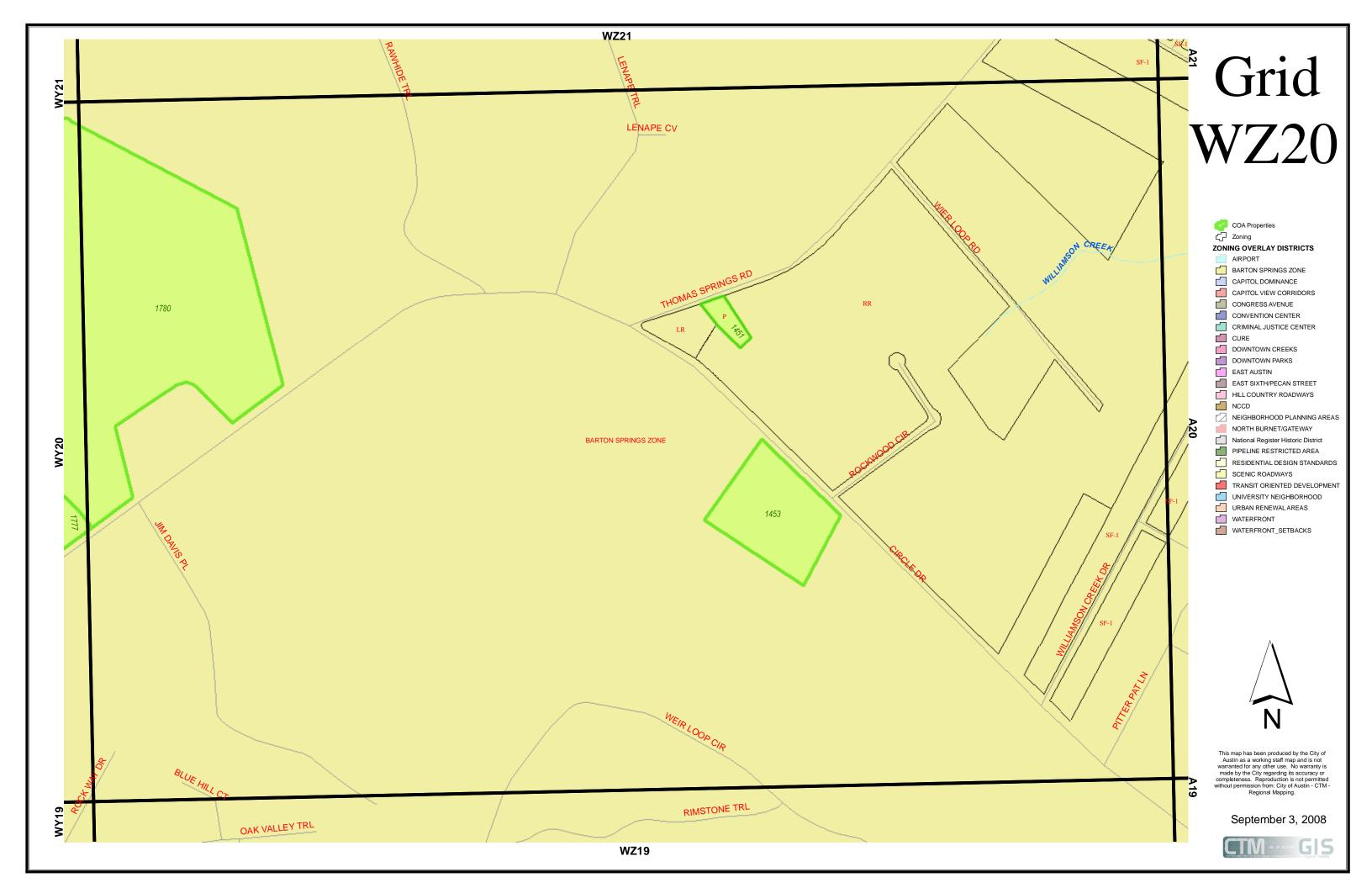
		WZ12
N		
WY12		
3		
1	2578	2569 BARTON SPRINGS ZONE
WY11		
_		
WY10		
3		
WZ10		

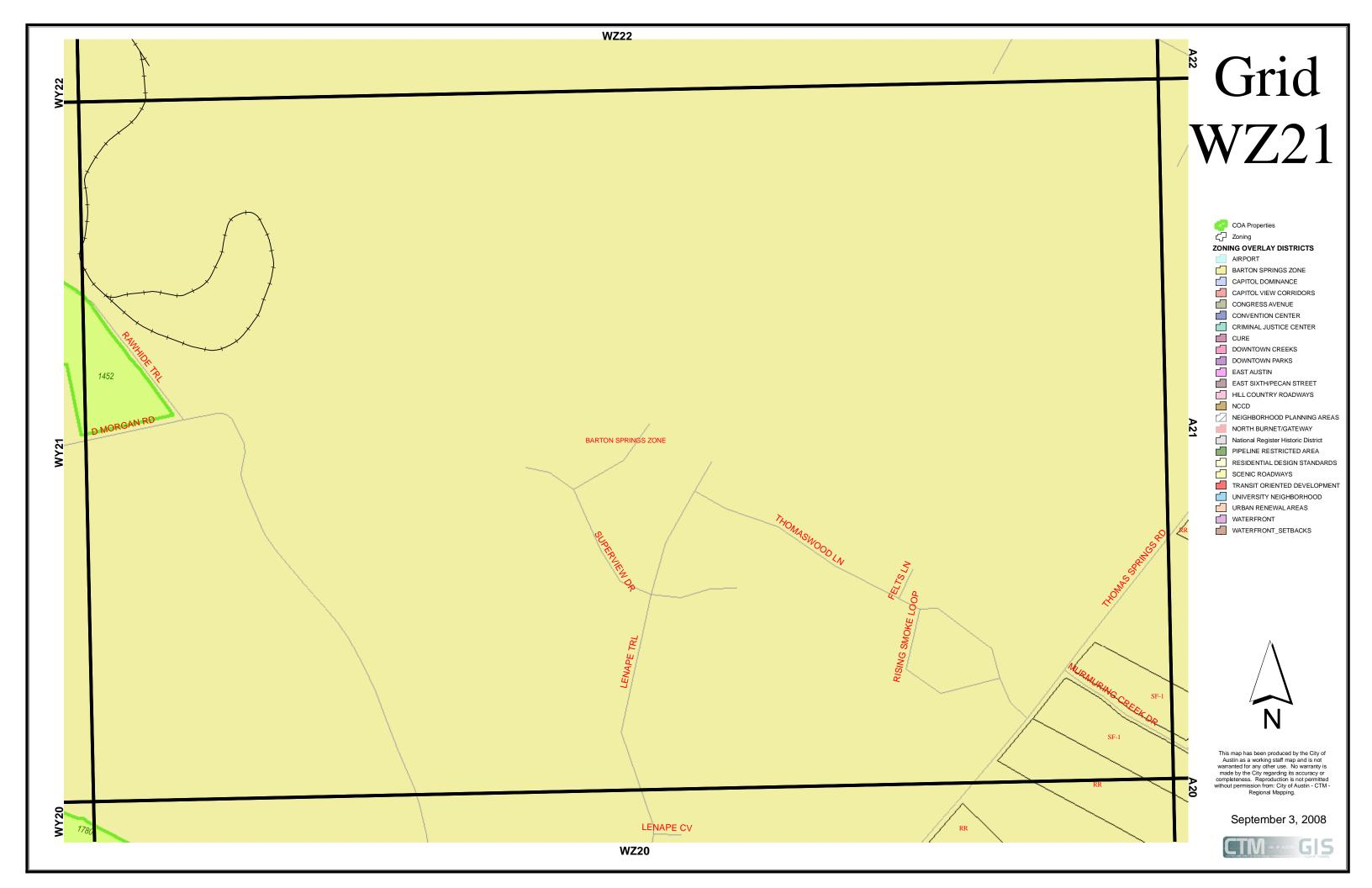


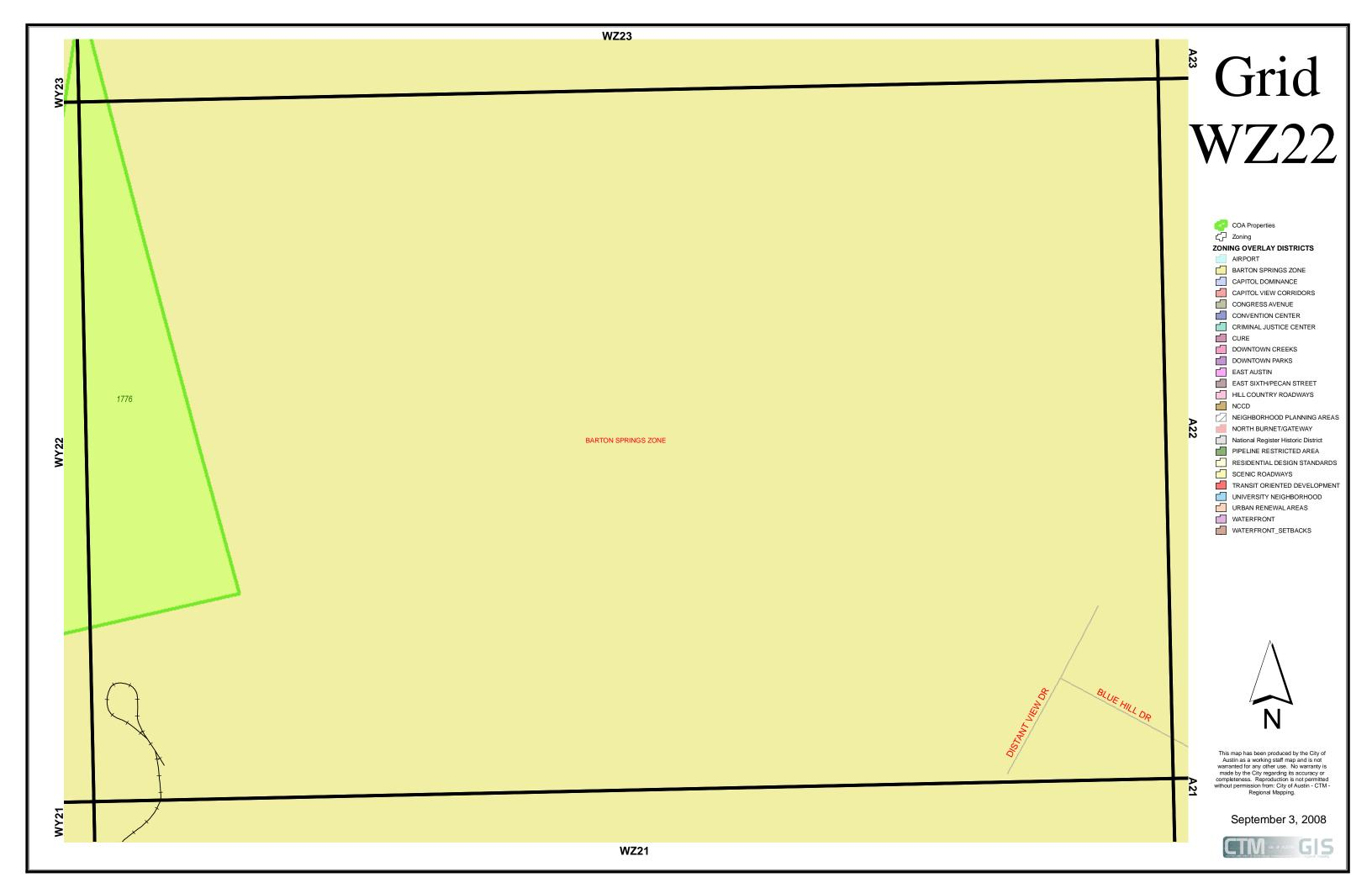


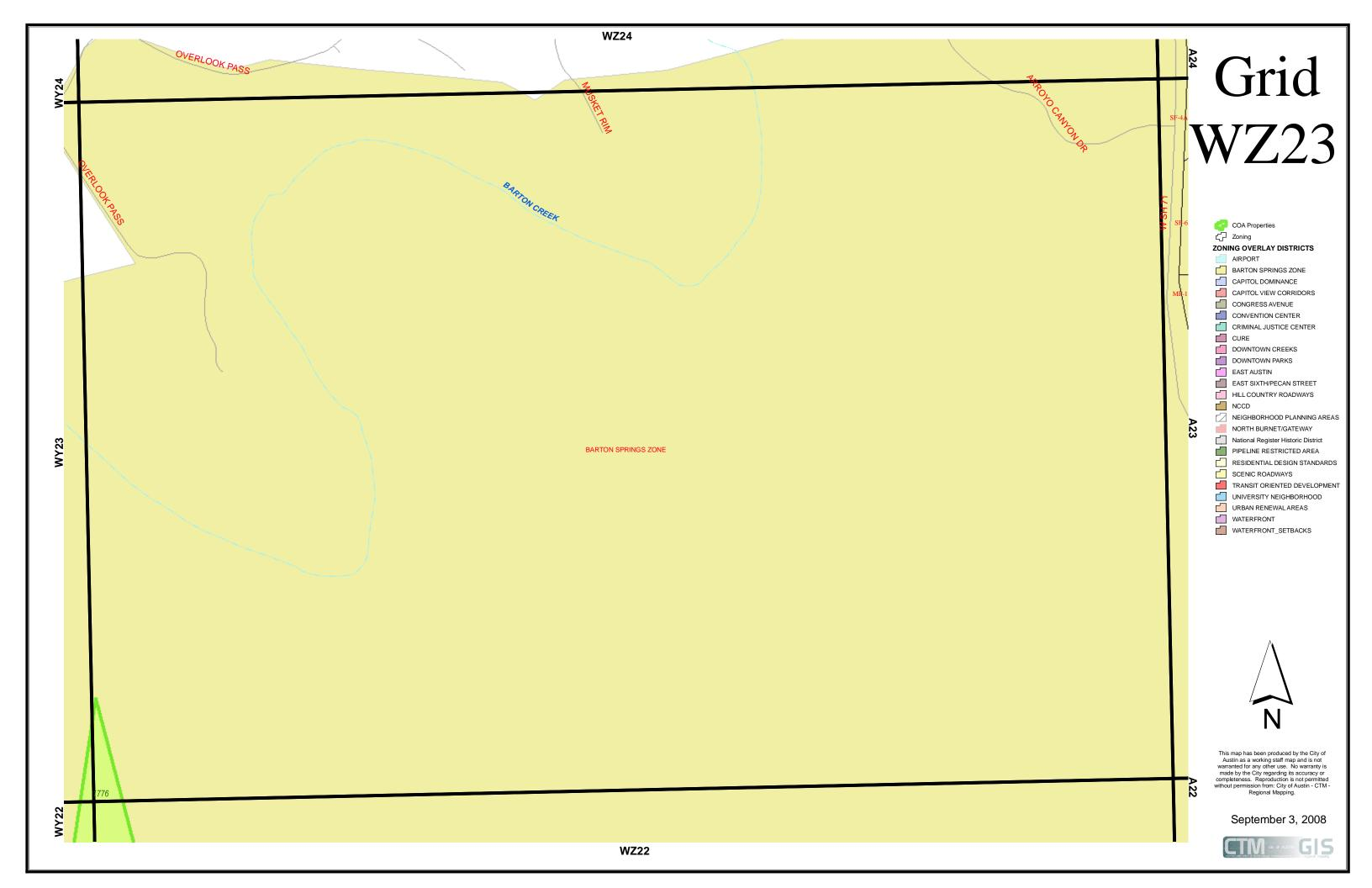


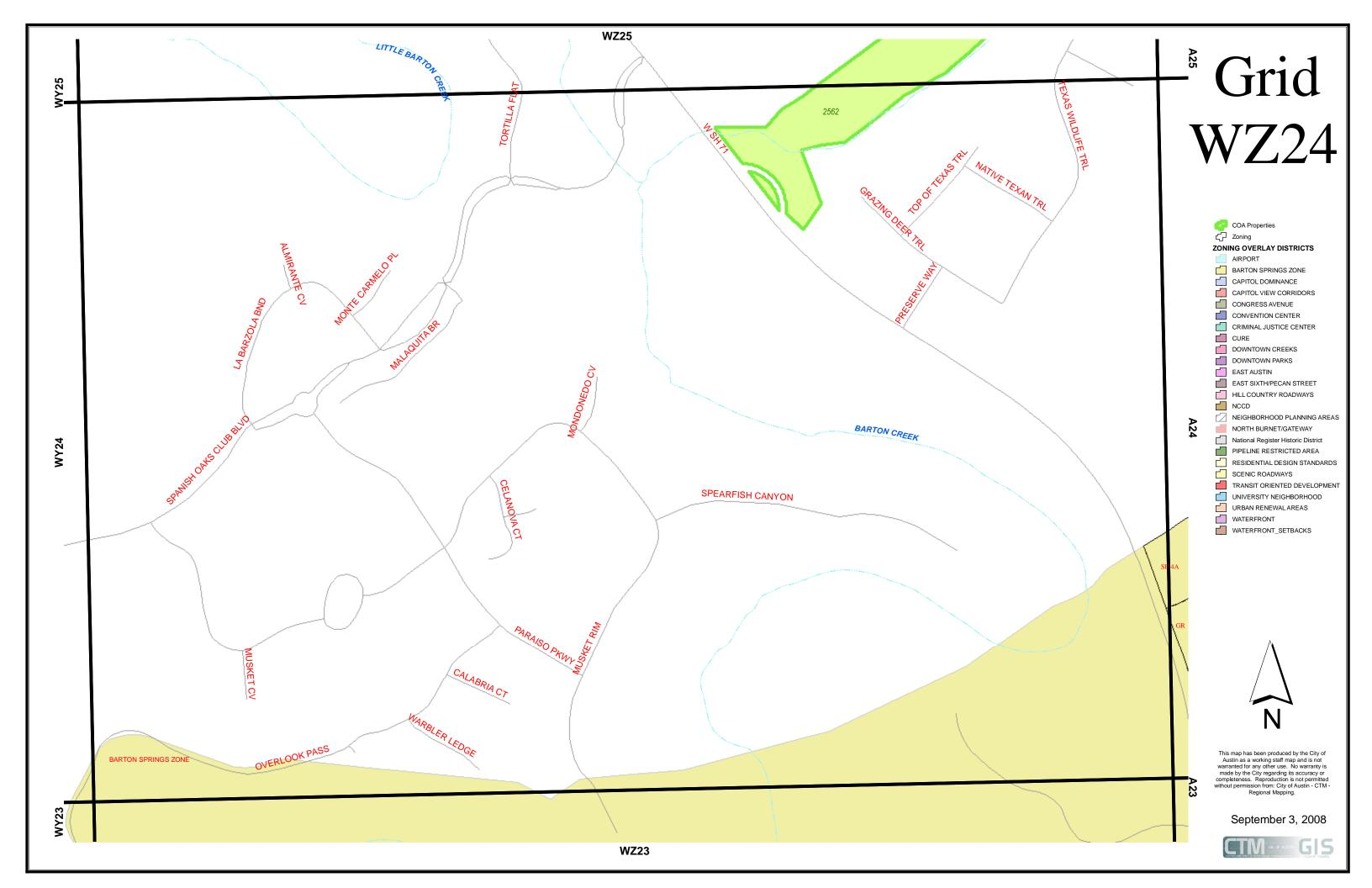






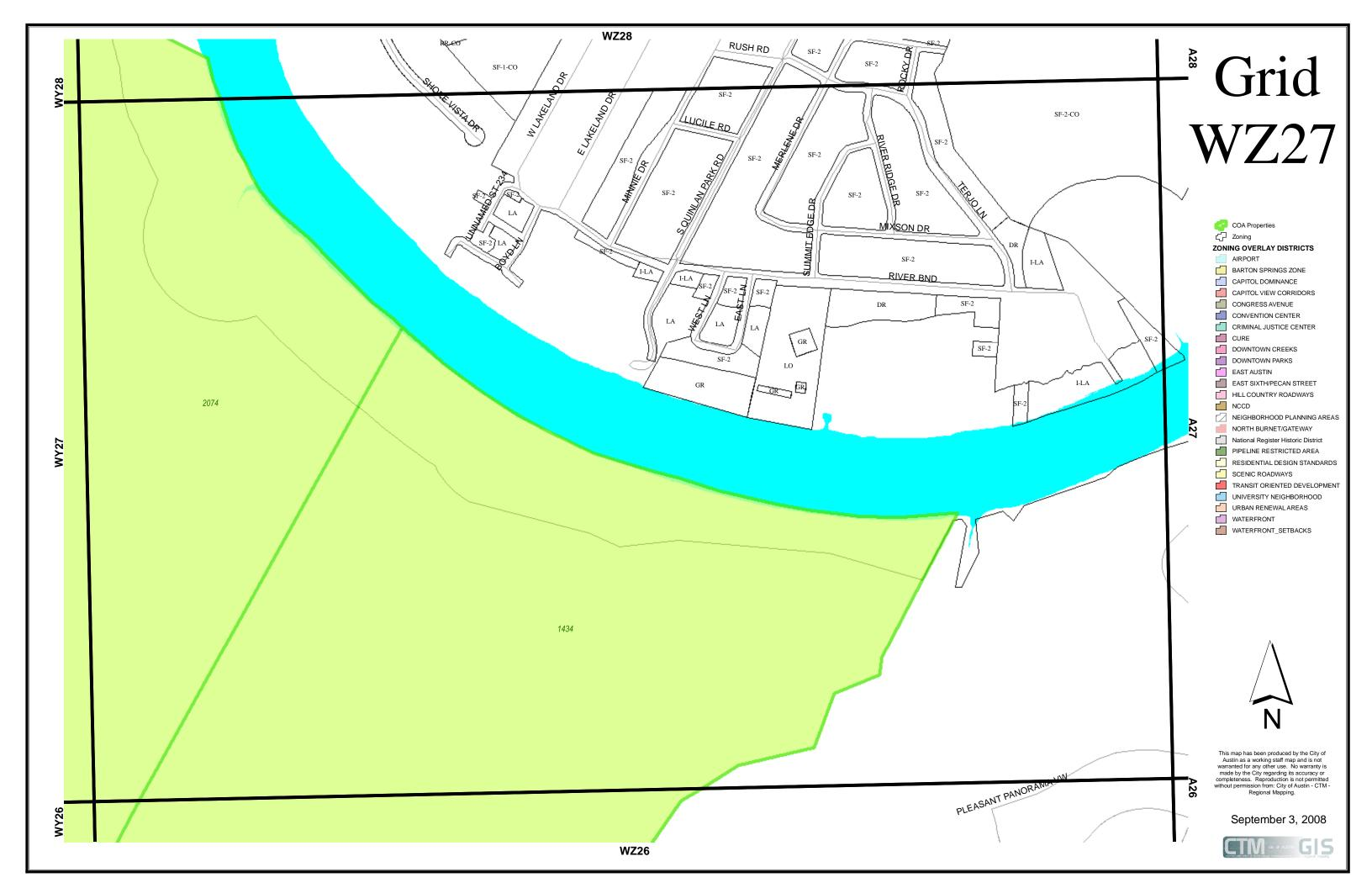


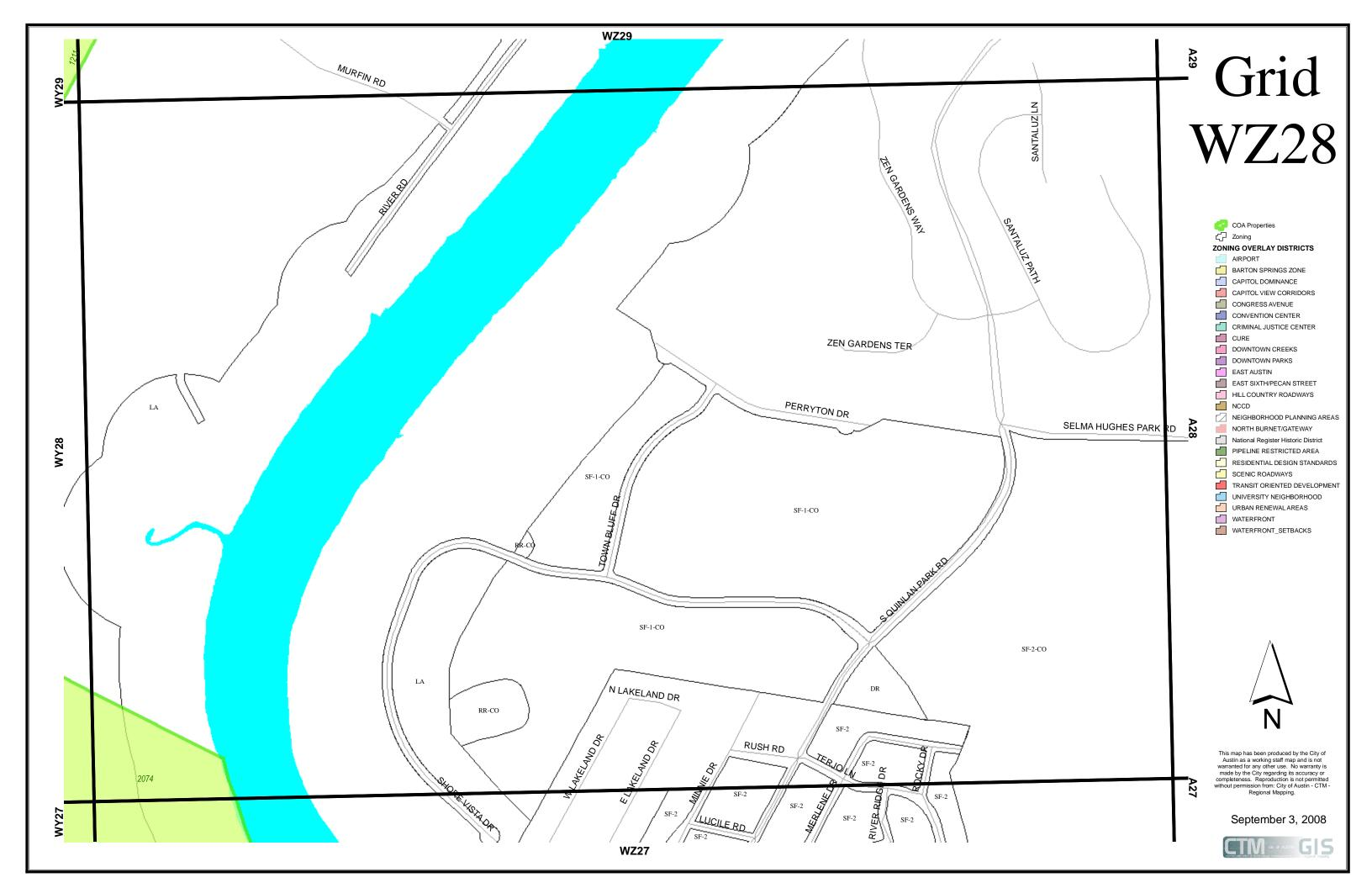


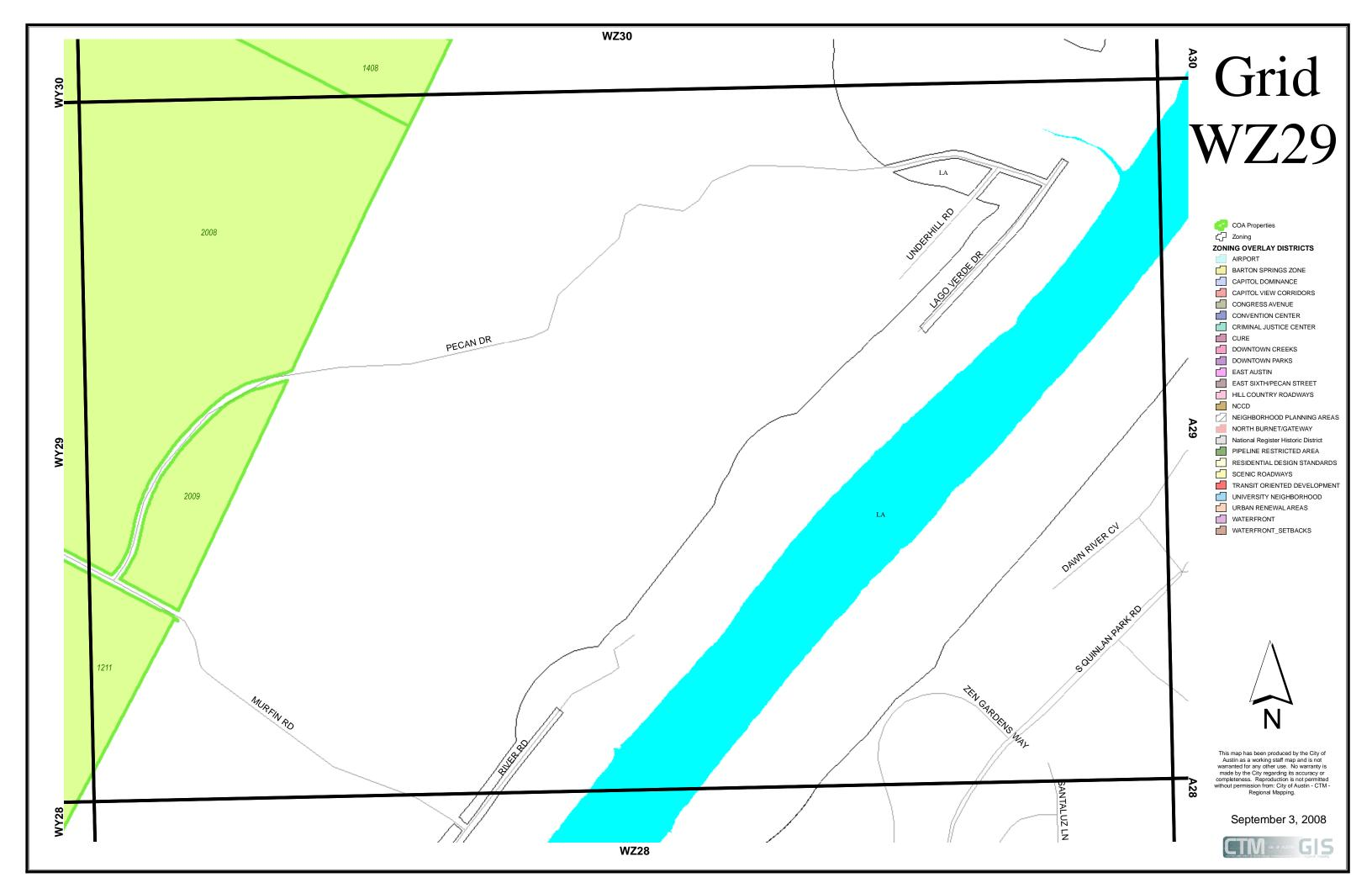












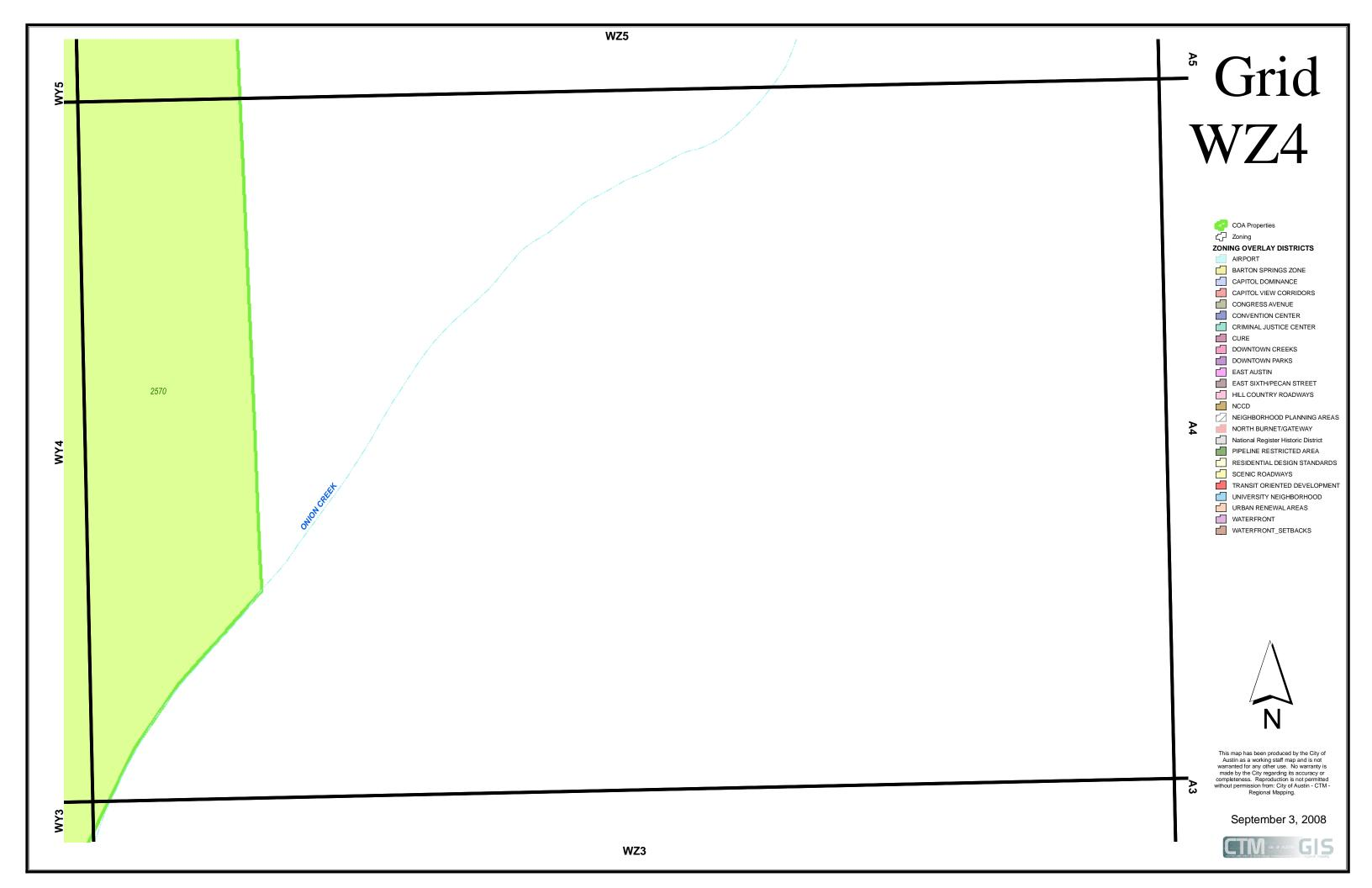


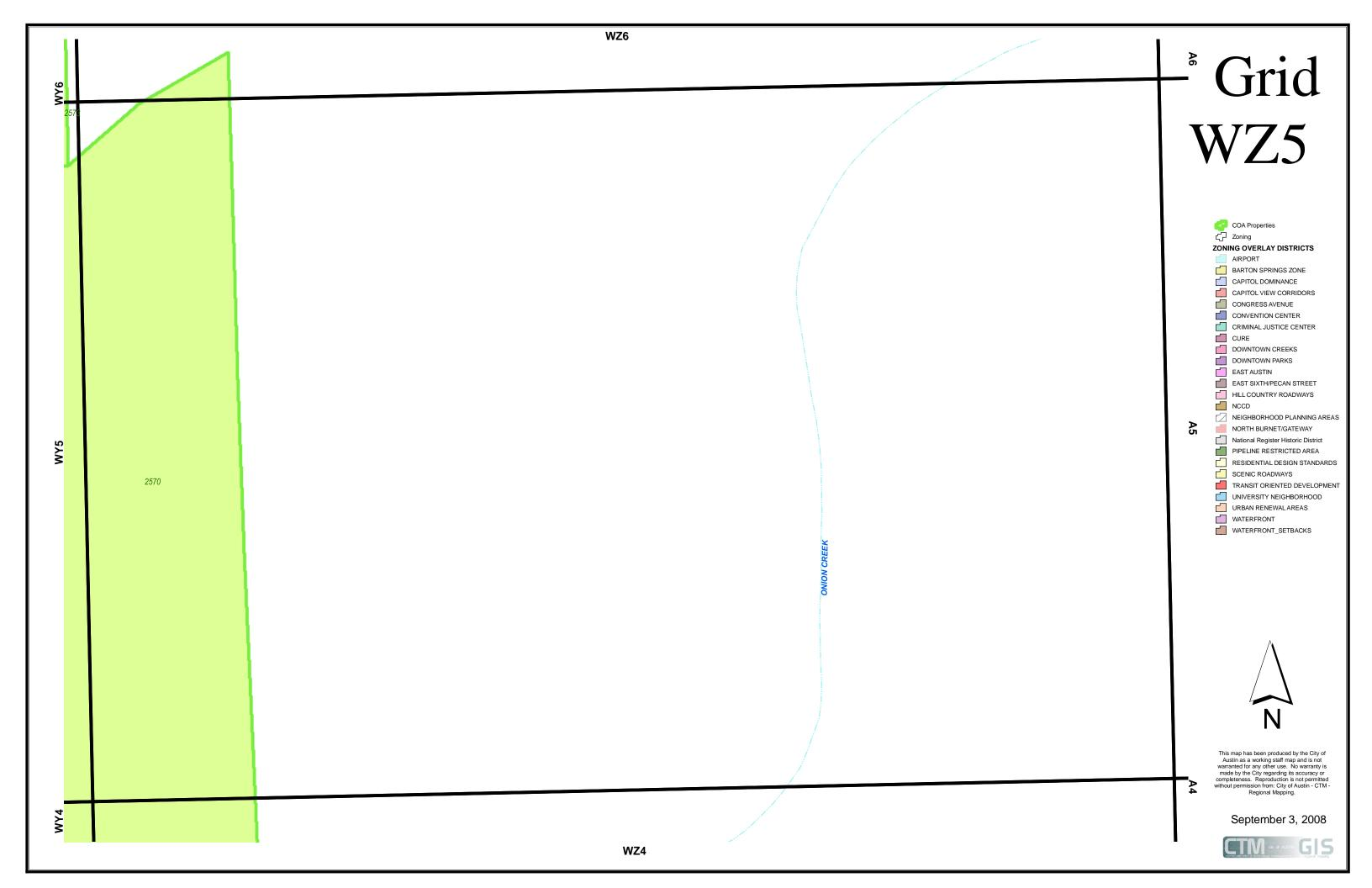












Т				
90				
WY56				
WY55				

- Grid WZ56



A56

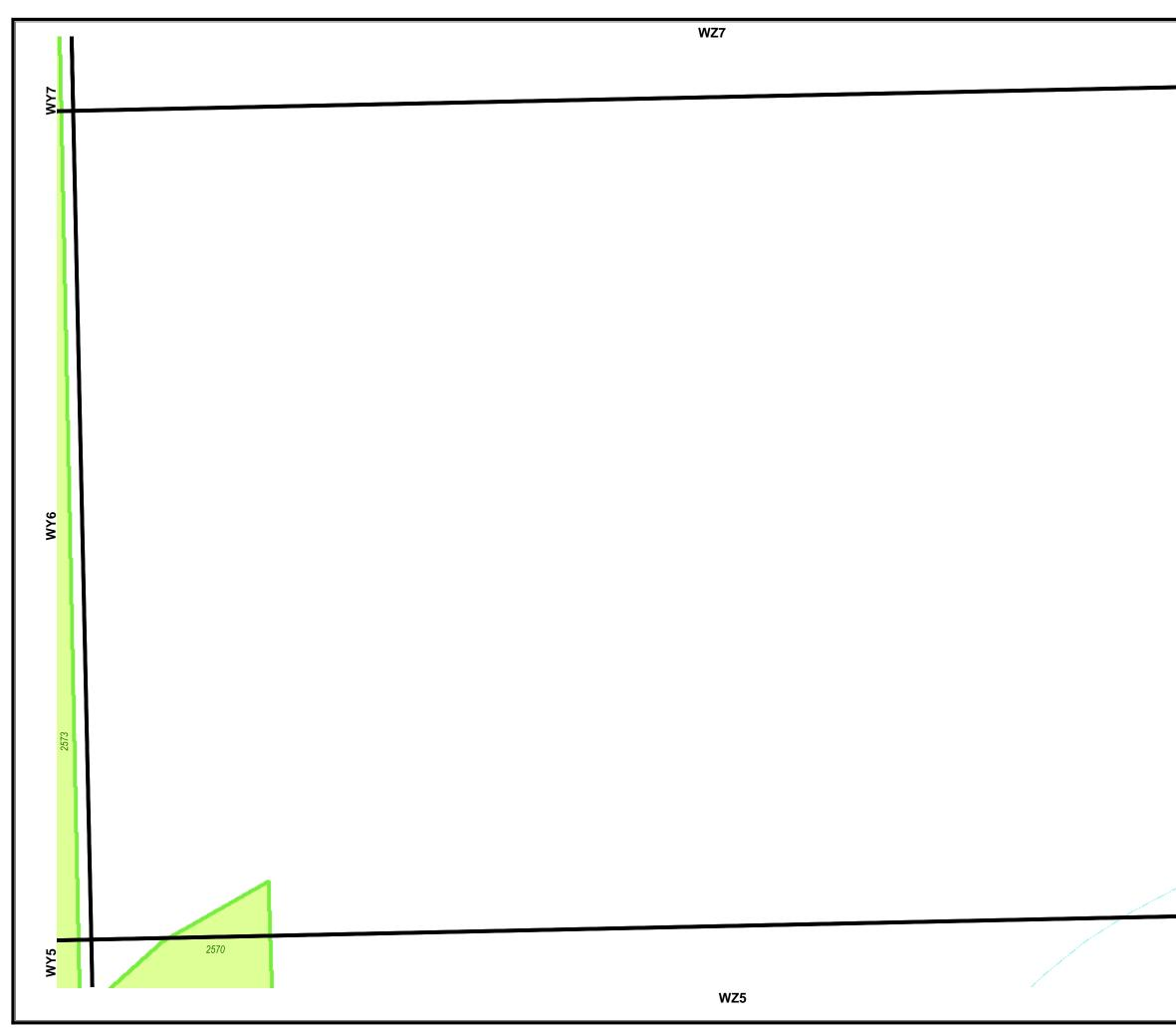
55




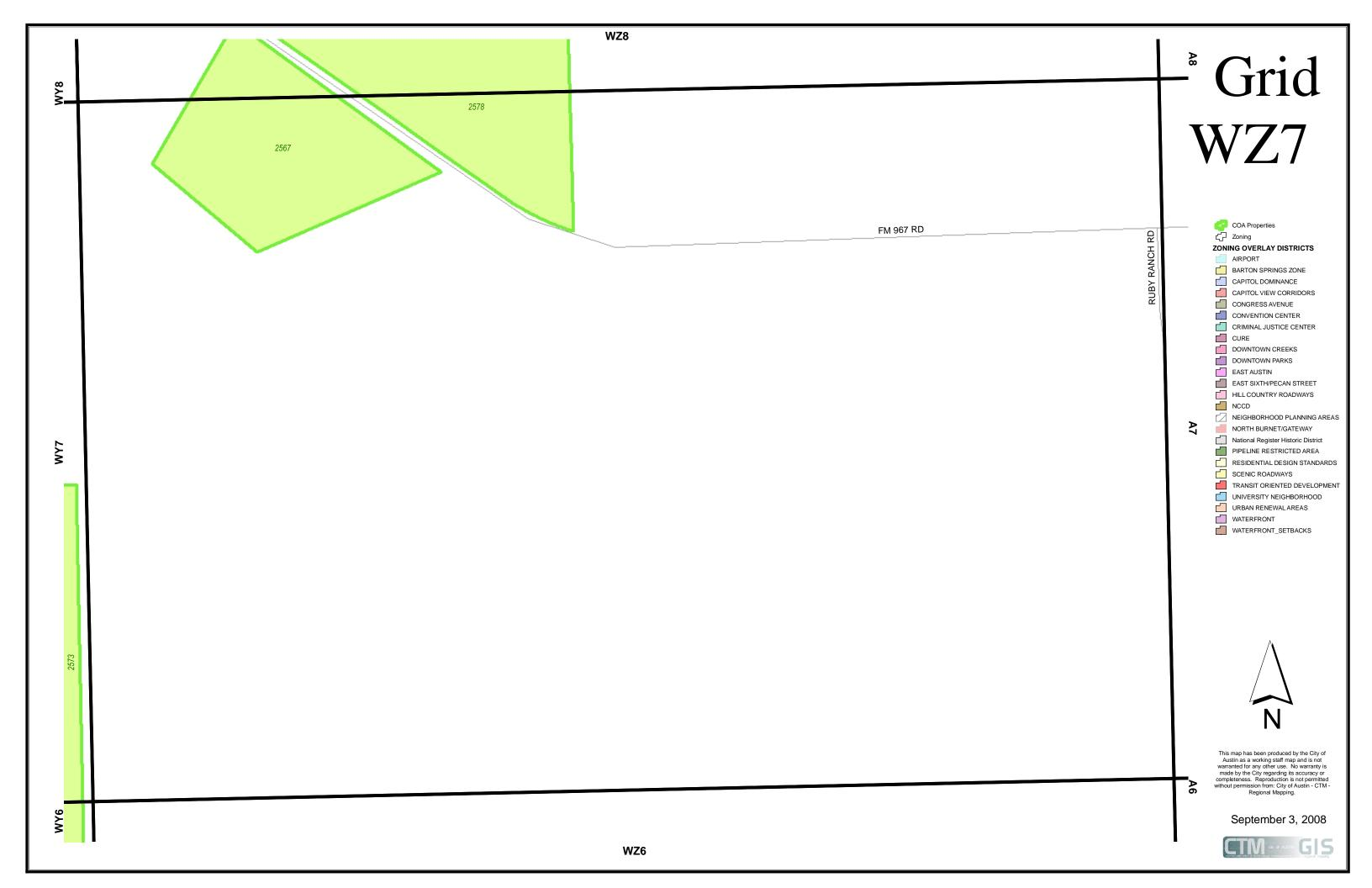
This map has been produced by the City of Austin as a working staff map and is not warranted for any other use. No warranty is made by the City regarding its accuracy or completeness. Reproduction is not permitted without permission from: City of Austin - CTM -Regional Mapping.

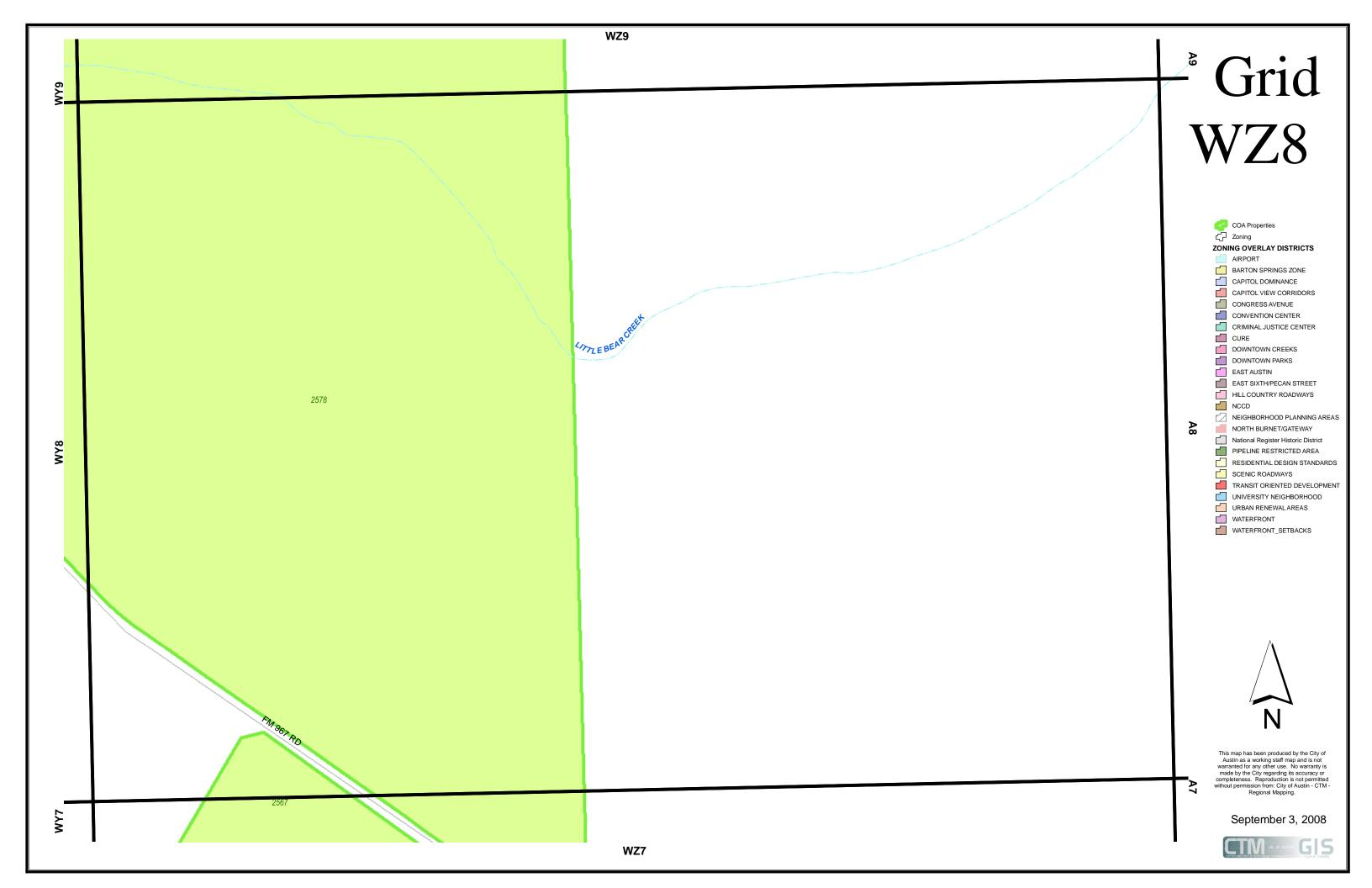
September 3, 2008

2547









50 NT TT TT TT TT TT TT TT TT TT			WZ10
50 NT TT TT TT TT TT TT TT TT TT			
50 NT TT TT TT TT TT TT TT TT TT			
50 NT TT TT TT TT TT TT TT TT TT	۲۱(
M MITLE BEAR CREEK MITLE BEAR CREEK	3		
M MITLE BEAR CREEK MITLE BEAR CREEK			
M MITLE BEAR CREEK MITLE BEAR CREEK			
M MITLE BEAR CREEK MITLE BEAR CREEK			
M MITLE BEAR CREEK MITLE BEAR CREEK			
M MITLE BEAR CREEK MITLE BEAR CREEK			
M MITLE BEAR CREEK MITLE BEAR CREEK			
M MITLE BEAR CREEK MITLE BEAR CREEK			
M MITLE BEAR CREEK MITLE BEAR CREEK			
M MITLE BEAR CREEK MITLE BEAR CREEK			
M MITLE BEAR CREEK MITLE BEAR CREEK			
M MITLE BEAR CREEK MITLE BEAR CREEK			
M MITLE BEAR CREEK MITLE BEAR CREEK			
M MITLE BEAR CREEK MITLE BEAR CREEK			
M MITLE BEAR CREEK MITLE BEAR CREEK			
M MITLE BEAR CREEK MITLE BEAR CREEK			
M MITLE BEAR CREEK MITLE BEAR CREEK			
M MITLE BEAR CREEK MITLE BEAR CREEK			
M MITLE BEAR CREEK MITLE BEAR CREEK			
M MITLE BEAR CREEK MITLE BEAR CREEK		2570	
LUTLE BEAR CREEK	67	2070	
8M	5		
8M		LITTLE READ	
	∧		
¥¥∠O			W/78
			₩ZO

