CENTRAL COMBINED PLANNING AREA DRAFT RECOMMENDATIONS RECOMENDACIONES PRELIMINARES, ÁREA DE PLANIFICACIÓN COMBINADA AL CENTRAL



Existing Urban Trails Proposed Urban Trails **PARD Parks, Draft Recommendations** Recommended park improvement Other PARD Park (owned and/or maintained) Population Change 2017-2040

////// Projected Population Growth over 200% **Environmental Features**

Other Non-PARD Open Space

Waterways

PARD Park Planning Area



Centers

Corridors



Creek Buffer - Greenbelt Priority

Imagine Austin Growth Framework



- 2 YMCA North Austin Community Recreation Center
- 3 Gustavo "Gus" L. Garcia Recreation Center
- 4 Northwest Recreation Center
- (5) Virginia L. Brown Recreation Center
- 7 Hancock Recreation Center
- Austin Recreation Center

Mamo Recreation Center

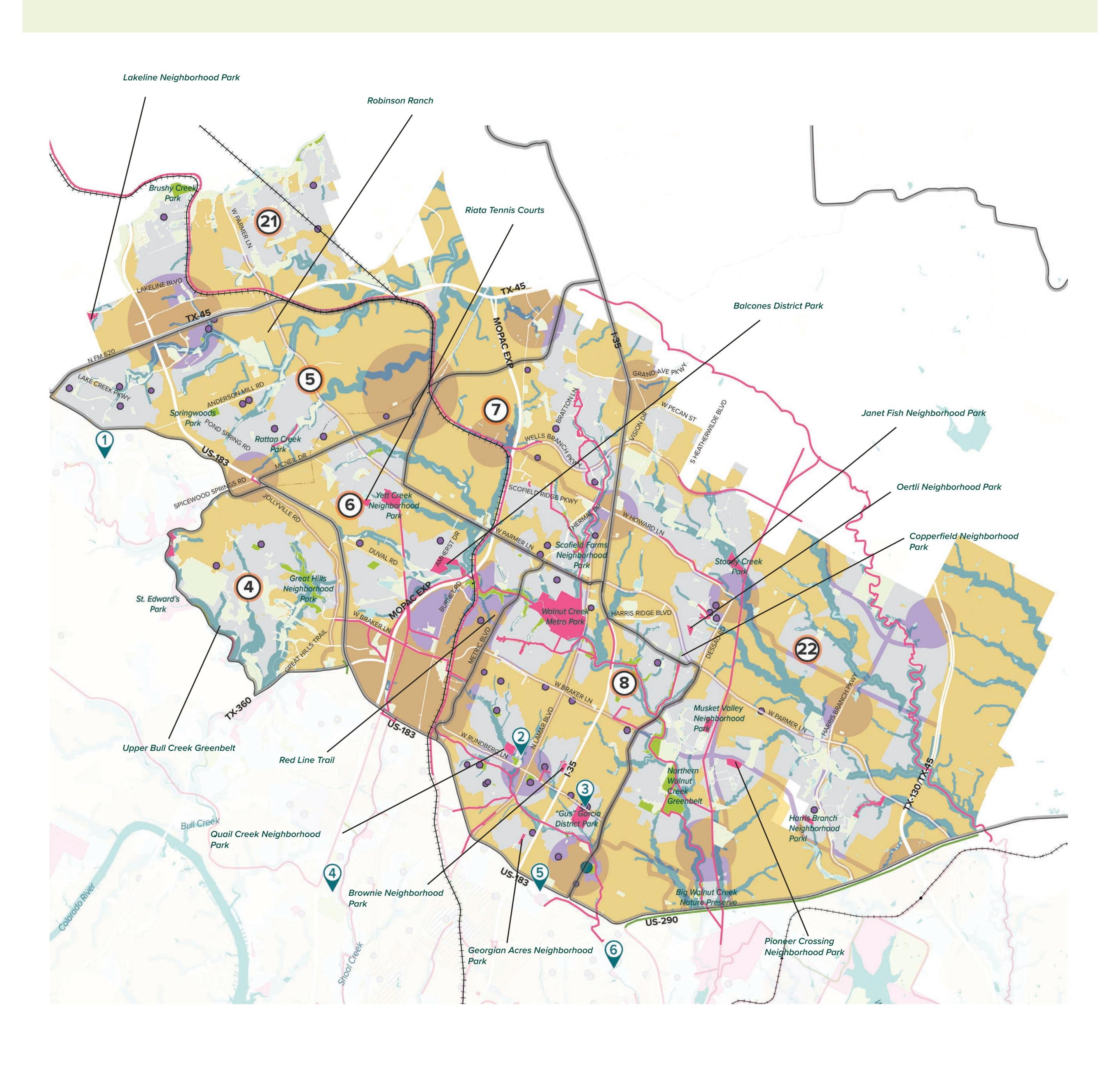
- 1 Delores Duffie Recreation Center & Britton, Durst, Howard and Spence Building
- Oswaldo A.B. Cantu / Pan-American Recreation Center
- 14 Lorraine "Grandma" Camacho Activity Center
- (5) Metz Recreation Center
- Danny G. McBeth Recreation Center & Annex Building
- South Austin Recreation Center

- MetroRail Commuter Line (Existing / Under Construction)
- Other (non-passenger) Rail Lines
- Downtown Austin
 - Airport

Community Landmarks

- PARD Cultural Facilities
- Schools

NORTH COMBINED PLANNING AREA DRAFT RECOMMENDATIONS RECOMENDACIONES PRELIMINARES, ÁREA DE PLANIFICACIÓN COMBINADA AL NORTE



Proposed Urban Trails PARD Parks, Draft Recommendations Recommended park improvement Other PARD Park (owned and/or maintained) Population Change 2017-2040 ///// Projected Population Growth over 200% **Environmental Features** Other Non-PARD Open Space

Urban Trails

Waterways

—— Existing Urban Trails

PARD Park-Deficient Area Layer More than 1/4 to 1/2 mile away from a PARD park Creek Buffer - Greenbelt Priority

Imagine Austin Growth Framework

Centers

Corridors

PARD Park Planning Area









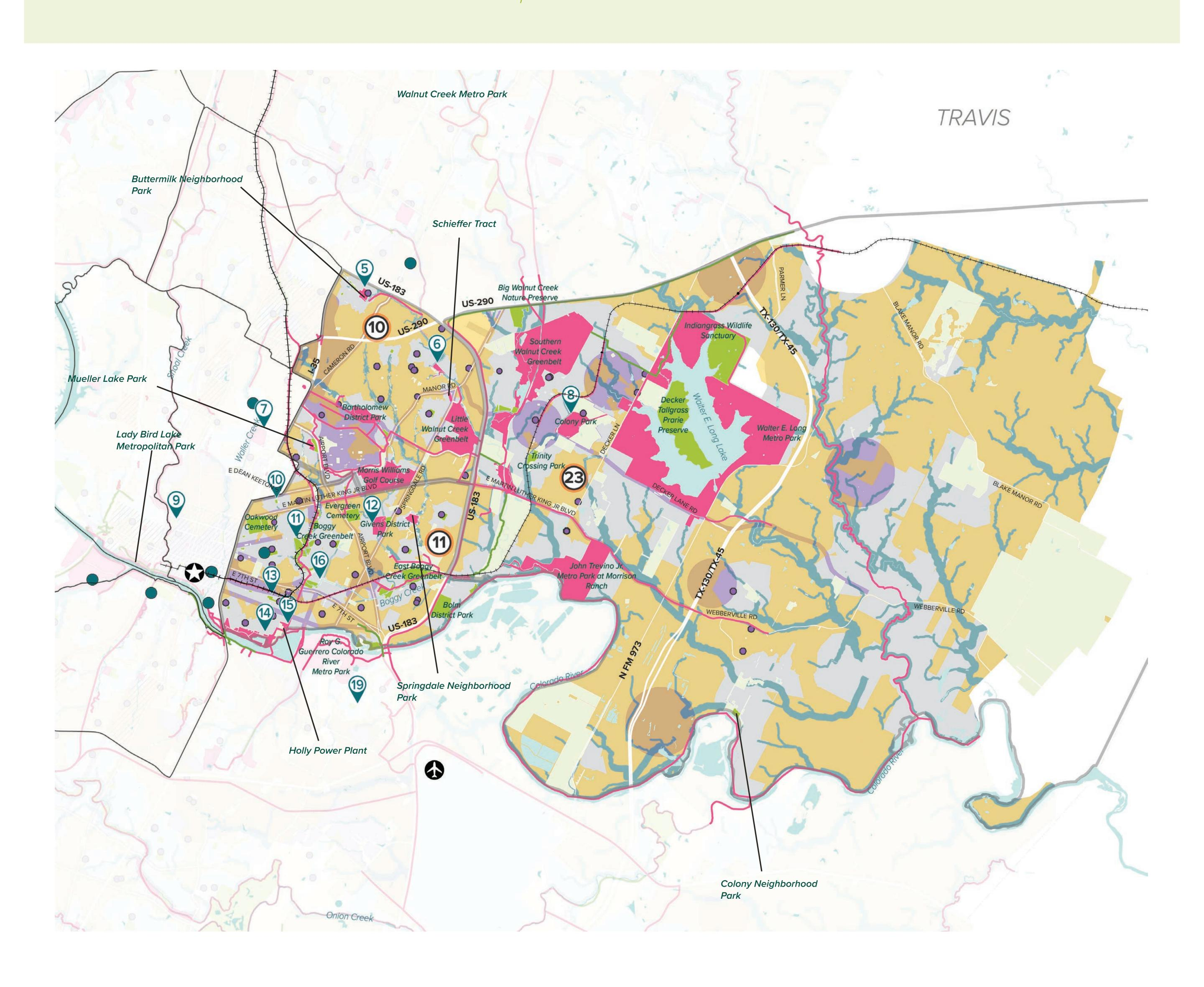
PARD Recreation/Community Centers

- Pickfair Community Center
- 2 YMCA North Austin Community Recreation Center
- 3 Gustavo "Gus" L. Garcia Recreation Center
- 4 Northwest Recreation Center
- 5 Virginia L. Brown Recreation Center 6 Dottie Jordan Recreation Center

Transportation

- ---- MetroRail Commuter Line (Existing / Under Construction)
- Other (non-passenger) Rail Lines
- Downtown Austin
- Airport
- **Community Landmarks**
- PARD Cultural Facilities Schools

EAST COMBINED PLANNING AREA DRAFT RECOMMENDATIONS RECOMENDACIONES PRELIMINARES, ÁREA DE PLANIFICACIÓN COMBINADA AL ESTE





PARD Park-Deficient Area Layer More than 1/4 to 1/2 mile away from a PARD park Creek Buffer - Greenbelt Priority Imagine Austin Growth Framework Centers Corridors PARD Park Planning Area (10) (11)

PARD Recreation/Community Centers 5 Virginia L. Brown Recreation Center 6 Dottie Jordan Recreation Center 7 Hancock Recreation Center 8 Turner/Roberts Recreation Center Austin Recreation Center (10) Alamo Recreation Center 1 Delores Duffie Recreation Center & Britton, Durst, Howard and Spence Building

 Givens Recreation Center (3) Oswaldo A.B. Cantu / Pan-American Recreation Center

(4) Lorraine "Grandma" Camacho Activity Center (5) Metz Recreation Center

6 Parque Zaragoza Recreation Center

Transportation

MetroRail Commuter Line (Existing / Under Construction)

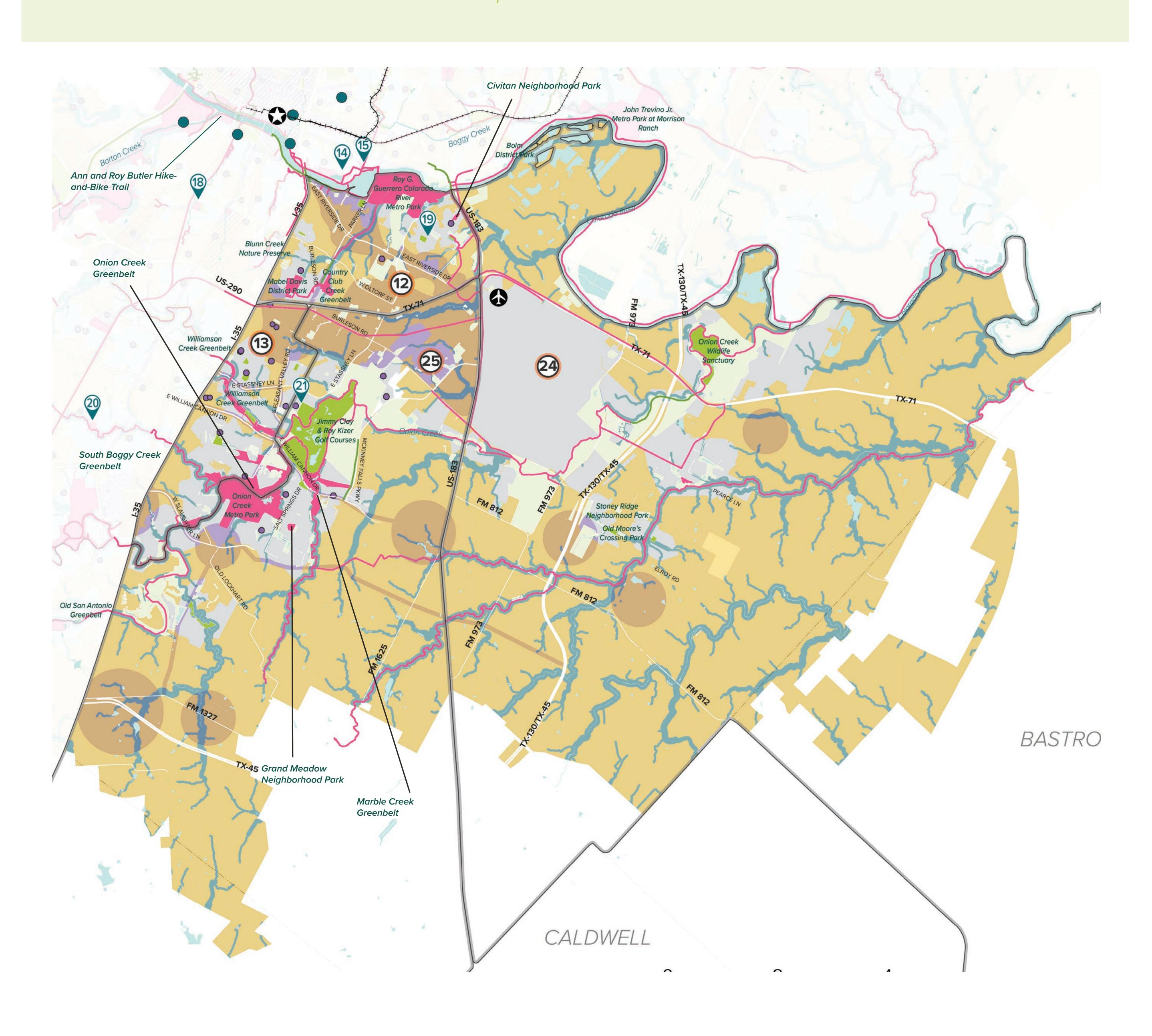
Other (non-passenger) Rail Lines

Downtown Austin ♠ Airport

Community Landmarks

 PARD Cultural Facilities Schools

SOUTHEAST COMBINED PLANNING AREA DRAFT RECOMMENDATIONS RECOMENDACIONES PRELIMINARES, ÁREA DE PLANIFICACIÓN COMBINADA AL SURESTE



—— Existing Urban Trails Proposed Urban Trails PARD Parks, Draft Recommendations Recommended park improvement Other PARD Park (owned and/or maintained) Population Change 2017-2040 Projected Population Growth over 200% **Environmental Features**

Other Non-PARD Open Space

Urban Trails

Waterways

Creek Buffer - Greenbelt Priority **Imagine Austin Growth Framework** Centers Corridors PARD Park Planning Area

More than 1/4 to 1/2 mile away from a PARD park


PARD Park-Deficient Area Layer

PARD Recreation/Community Centers

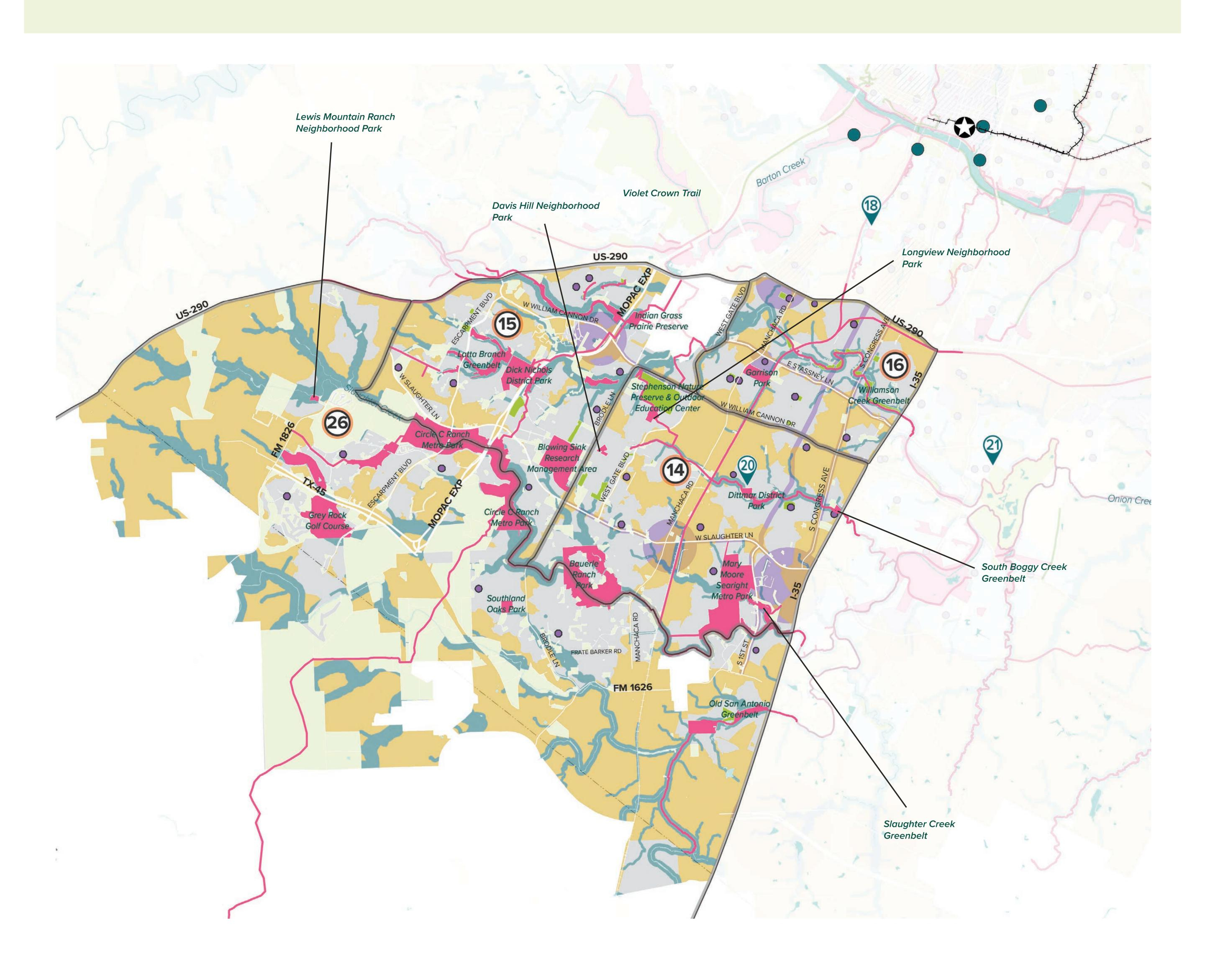
- 14 Lorraine "Grandma" Camacho Activity Center
- (5) Metz Recreation Center
- 18 South Austin Recreation Center
- Montopolis Recreation Center 20 Dittmar Recreation Center
- ② Dove Springs Recreation Center

Transportation

- MetroRail Commuter Line (Existing / Under Construction)
- Other (non-passenger) Rail Lines
- Downtown Austin
- Airport
- **Community Landmarks**
- PARD Cultural Facilities Schools



SOUTHWEST COMBINED PLANNING AREA DRAFT RECOMMENDATIONS RECOMENDACIONES PRELIMINARES, ÁREA DE PLANIFICACIÓN COMBINADA AL SUROESTE





—— Existing Urban Trails

---- Proposed Urban Trails

PARD Parks, Draft Recommendations

Recommended park improvement Other PARD Park (owned and/or maintained)

Population Change 2017-2040 Projected Population Growth over 200%

Other Non-PARD Open Space

Environmental Features

Waterways

PARD Park-Deficient Area Layer

More than 1/4 to 1/2 mile away from a PARD park Creek Buffer - Greenbelt Priority

Imagine Austin Growth Framework

Centers

Corridors

PARD Park Planning Area







PARD Recreation/Community Centers

South Austin Recreation Center

20 Dittmar Recreation Center

21 Dove Springs Recreation Center

Transportation

---- MetroRail Commuter Line (Existing / Under Construction)

Other (non-passenger) Rail Lines

Downtown Austin

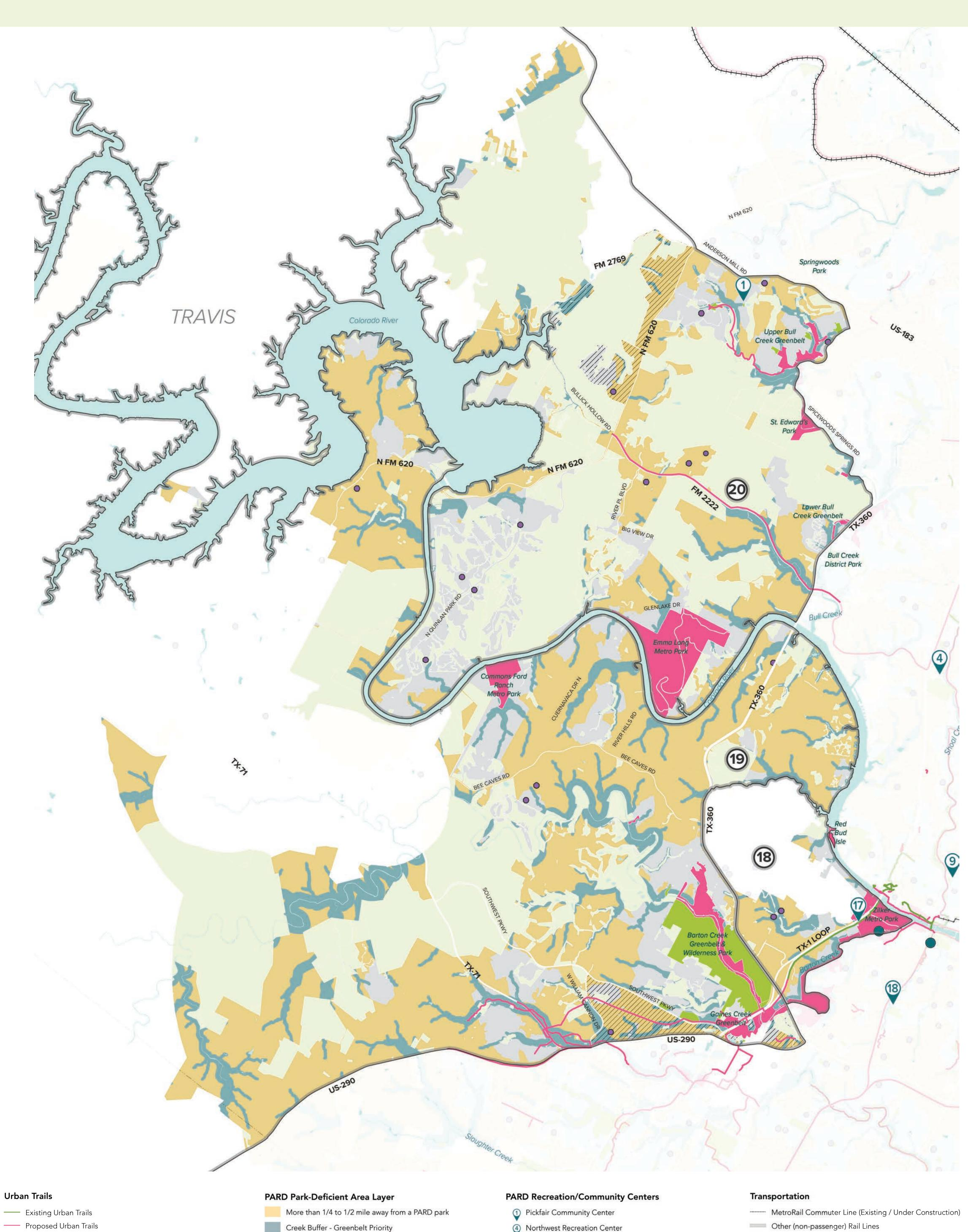
Airport

Community Landmarks PARD Cultural Facilities

Schools

WEST COMBINED PLANNING AREA

DRAFT RECOMMENDATIONS RECOMENDACIONES PRELIMINARES, ÁREA DE PLANIFICACIÓN COMBINADA AL OESTE



—— Existing Urban Trails

Proposed Urban Trails

PARD Parks, Draft Recommendations

Recommended park improvement Other PARD Park (owned and/or maintained)

Population Change 2017-2040 ////// Projected Population Growth over 200%

Environmental Features

Waterways

Other Non-PARD Open Space

Imagine Austin Growth Framework

Centers

Corridors PARD Park Planning Area





- 4 Northwest Recreation Center
- Austin Recreation Center
- Danny G. McBeth Recreation Center & Annex Building
- ® South Austin Recreation Center

Other (non-passenger) Rail Lines

- Downtown Austin
- ♠ Airport

Community Landmarks

 PARD Cultural Facilities Schools